OGC SensorThings API Part 1

Sensing Version 1.1

Open Geospatial Consortium

Submission Date: <yyyy-mm-dd>

Approval Date: <yyyy-mm-dd>

Publication Date: <yyyy-mm-dd>

External identifier of this OGC® document: http://www.opengis.net/doc/is/sensorthings/1.1

URL for this OGC® document:

Additional Formats (informative):

Please refer to the errata for this document, which may include some normative corrections.

Internal reference number of this OGC® document: 18-088

Version: 1.1

Category: OGC® Implementation Specification

Editors: Steve Liang, Tania Khalafbeigi, Hylke van der Schaaf

OGC SensorThings API Part 1: Sensing Version 1.1

Copyright notice

Copyright © 2019 Open Geospatial Consortium

To obtain additional rights of use, visit http://www.opengeospatial.org/legal/

Warning

This document is not an OGC Standard. This document is distributed for review and comment. This document is subject to change without notice and may not be referred to as an OGC Standard.

Recipients of this document are invited to submit, with their comments, notification of any relevant patent rights of which they are aware and to provide supporting documentation.

Document type: OGC® Standard

Document subtype:

Document stage: Draft

Document language: English

License Agreement

Permission is hereby granted by the Open Geospatial Consortium, ("Licensor"), free of charge and subject to the terms set forth below, to any person obtaining a copy of this Intellectual Property and any associated documentation, to deal in the Intellectual Property without restriction (except as set forth below), including without limitation the rights to implement, use, copy, modify, merge, publish, distribute, and/or sublicense copies of the Intellectual Property, and to permit persons to whom the Intellectual Property is furnished to do so, provided that all copyright notices on the intellectual property are retained intact and that each person to whom the Intellectual Property is furnished agrees to the terms of this Agreement.

If you modify the Intellectual Property, all copies of the modified Intellectual Property must include, in addition to the above copyright notice, a notice that the Intellectual Property includes modifications that have not been approved or adopted by LICENSOR.

THIS LICENSE IS A COPYRIGHT LICENSE ONLY, AND DOES NOT CONVEY ANY RIGHTS UNDER ANY PATENTS THAT MAY BE IN FORCE ANYWHERE IN THE WORLD.

THE INTELLECTUAL PROPERTY IS PROVIDED "AS IS", WITHOUT WARRANTY OF ANY KIND, EXPRESS OR IMPLIED, INCLUDING BUT NOT LIMITED TO THE WARRANTIES OF MERCHANTABILITY, FITNESS FOR A PARTICULAR PURPOSE, AND NONINFRINGEMENT OF THIRD PARTY RIGHTS. THE COPYRIGHT HOLDER OR HOLDERS INCLUDED IN THIS NOTICE DO NOT WARRANT THAT THE FUNCTIONS CONTAINED IN THE INTELLECTUAL PROPERTY WILL MEET YOUR REQUIREMENTS OR THAT THE OPERATION OF THE INTELLECTUAL PROPERTY WILL BE UNINTERRUPTED OR ERROR FREE. ANY USE OF THE INTELLECTUAL PROPERTY SHALL BE MADE ENTIRELY AT THE USER'S OWN RISK. IN NO EVENT SHALL THE COPYRIGHT HOLDER OR ANY CONTRIBUTOR OF INTELLECTUAL PROPERTY RIGHTS TO THE INTELLECTUAL PROPERTY BE LIABLE FOR ANY CLAIM, OR ANY DIRECT, SPECIAL, INDIRECT OR CONSEQUENTIAL DAMAGES, OR ANY DAMAGES WHATSOEVER RESULTING FROM ANY ALLEGED INFRINGEMENT OR ANY LOSS OF USE, DATA OR PROFITS, WHETHER IN AN ACTION OF CONTRACT, NEGLIGENCE OR UNDER ANY OTHER LEGAL THEORY, ARISING OUT OF OR IN CONNECTION WITH THE IMPLEMENTATION, USE, COMMERCIALIZATION OR PERFORMANCE OF THIS INTELLECTUAL PROPERTY.

This license is effective until terminated. You may terminate it at any time by destroying the Intellectual Property together with all copies in any form. The license will also terminate if you fail to comply with any term or condition of this Agreement. Except as provided in the following sentence, no such termination of this license shall require the termination of any third party end-user sublicense to the Intellectual Property which is in force as of the date of notice of such termination. In addition, should the Intellectual Property, or the operation of the Intellectual Property, infringe, or in LICENSOR's sole opinion be likely to infringe, any patent, copyright, trademark or other right of a third party, you agree that LICENSOR, in its sole discretion, may terminate this license without any compensation or liability to you, your licensees or any other party. You agree upon termination of any kind to destroy or cause to be destroyed the Intellectual Property together with all copies in any form, whether held by you or by any third party.

Except as contained in this notice, the name of LICENSOR or of any other holder of a copyright in all or part of the Intellectual Property shall not be used in advertising or otherwise to promote the sale, use or other dealings in this Intellectual Property without prior written authorization of LICENSOR or such copyright holder. LICENSOR is and shall at all times be the sole entity that may authorize you or any third party to use certification marks, trademarks or other special designations to indicate compliance with any LICENSOR standards or specifications. This Agreement is governed by the laws of the Commonwealth of Massachusetts. The application to this Agreement of the United Nations Convention on Contracts for the International Sale of Goods is hereby expressly excluded. In the event any provision of this Agreement shall be deemed unenforceable, void or invalid, such provision shall be modified so as to make it valid and enforceable, and as so modified the entire Agreement shall remain in full force and effect. No decision, action or inaction by LICENSOR shall be construed to be a waiver of any rights or remedies available to it.

Table of Contents

Table of Figures	6
Table of Tables.	
Table of Requirements	
Abstract	
Keywords	
Preface	
Changes in version 1.1.	
Submitting organizations	
Submitters	
1. Scope	
2. Conformance	
3. References	20
4. Terms and Definitions	21
4.1. Collection	21
4.2. Entity	21
4.3. Entity sets	21
4.4. (Internet of) Thing	21
4.5. Measurement.	21
4.6. Observation	21
4.7. Observation Result	21
4.8. Resource	
4.9. REST	
4.10. Sensor	
5. Conventions	23
5.1. Presentation of Requirements and Recommendations	
5.2. Identifiers	23
6. Symbols (and abbreviated terms)	
7. SensorThings API overview	
7.1. Who should use the OGC SensorThings API	
7.2. Benefits of the OGC SensorThings API	
7.3. SensorThings API Overview	
7.4. SensorThings API and ISO/OGC Observations and Measurements	27
7.5. SensorThings API and OASIS OData	27
7.6. SensorThings API and OGC Key-Value Pair (KVP) Encodings	
7.7. SensorThings API and Security	
8. The SensorThings API Sensing Entities	29
8.1. Common Control Information	
8.2. The Sensing Entities	

8.2.1. Thing	31
8.2.2. Location	33
8.2.3. HistoricalLocation	35
8.2.4. Datastream	38
8.2.5. Sensor	42
8.2.6. ObservedProperty	44
8.2.7. Observation	45
8.2.8. FeatureOfInterest	48
9. SensorThings Service Interface	51
9.1. URI Components	51
9.2. Resource Path	51
9.2.1. Usage 1: no resource path	52
9.2.2. Usage 2: address to a collection of entities	54
9.2.3. Usage 3: address to an entity in a collection	55
9.2.4. Usage 4: address to a property of an entity	56
9.2.5. Usage 5: address to the value of an entity's property	56
9.2.6. Usage 6: address to a navigation property (navigationLink)	57
9.2.7. Usage 7: address to an associationLink	57
9.2.8. Usage 8: nested resource path	58
9.3. Requesting Data	58
9.3.1. Evaluating System Query Options	60
9.3.2. Specifying Properties to Return.	61
9.3.2.1. \$expand	61
9.3.2.2. \$select.	63
9.3.3. Query Entity Sets	64
9.3.3.1. \$orderby	64
9.3.3.2. \$top	65
9.3.3.3. \$skip	66
9.3.3.4. \$count	66
9.3.3.5. \$filter	67
9.3.3.5.1. Built-in filter operations	69
9.3.3.5.2. Built-in query functions	70
9.3.3.6. Server-Driven Paging (nextLink).	72
10. SensorThings Sensing Create-Update-Delete	73
10.1. Overview	74
10.2. Create an entity	74
10.2.1. Request	76
10.2.1.1. Link to existing entities when creating an entity	77
10.2.1.2. Create related entities when creating an entity	78
10.2.2. Response	80
10.3. Update an entity	80

10.3.1. Request	81
10.3.2. Response	82
10.4. Delete an entity	82
10.4.1. Request	82
11. Batch Requests	84
11.1. Introduction	84
11.2. Batch-processing request	84
11.2.1. Batch request body example	85
11.2.2. Referencing new entities in a change set example.	86
11.3. Batch-processing response	88
11.4. Asynchronous batch requests	89
12. SensorThings MultiDatastream extension	92
13. SensorThings Data Array Extension	. 100
13.1. Retrieve a Datastream's Observation entities in dataArray	. 100
13.1.1. Request	. 100
13.1.2. Response	. 101
13.2. Create Observation entities with dataArray	. 104
13.2.1. Request	. 104
13.2.2. Response	. 107
14. SensorThings Sensing MQTT Extension	. 108
14.1. Create a SensorThings Observation with MQTT Publish	. 108
14.1.1. Link to existing entities when creating an Observation entity	. 109
14.1.2. Create related entities when creating an Observation entity (deep insert)	. 109
14.2. Receive updates with MQTT Subscribe	. 109
14.2.1. Receive updates of a SensorThings entity set with MQTT Subscribe	. 110
14.2.2. Receive updates of a SensorThings entity with MQTT Subscribe	. 110
14.2.3. Receive updates of a SensorThings entity's property with MQTT Subscribe	. 111
14.2.4. Receive updates of the selected properties of the newly created entities or updated	
entities of a SensorThings entity set with MQTT Subscribe	. 111
Annex A: Conformance Class Abstract Test Suite (Normative)	. 112
A.1. SensorThings Read (Core) Tests	. 112
A.2. SensorThings API Filtering Extension Tests	. 119
A.3. SensorThings API Create-Update-Delete Extension Tests.	. 123
A.4. SensorThings API Batch Request Extension Tests	. 126
A.5. SensorThings API MultipleDatastream Tests	. 127
A.6. SensorThings API Data Array Extension	
A.7. SensorThings API Observation Creation via MQTT Extension Tests	. 130
A.8. SensorThings API Receiving Updates via MQTT Extension Tests	. 131
Annex B: Revision history	. 133
Annex C: Bibliography	. 136

Table of Figures

- Figure 1 IoT Reference Model (adapted from [ITU-T Y.2060])
- Figure 2 Sensing Entities
- Figure 3 MultiDatastream Extension Entities
- Figure 4 Creating Observations using MQTT publish, and receive notifications for Observations with MQTT
- Figure 5 Sequence diagram for receiving updates using MQTT subscribe

Table of Tables

- Table 1 SensorThings API Sensing entities and equivalent concepts in O&M 2.0
- Table 2 Common control information
- Table 3 Properties of a Thing entity
- Table 4 Direct relation between a Thing entity and other entity types
- Table 5 Properties of a Location entity
- Table 6 Direct relation between a Location entity and other entity types
- Table 7 List of some code values used for identifying types for the encodingType of the Location and FeatureOfInterest entity
- Table 8 Properties of a Historical Location entity
- Table 9 Direct relation between an HistoricalLocation entity and other entity types
- Table 10 Properties of a Datastream entity
- Table 11 Direct relation between a Datastream entity and other entity types
- Table 12 List of some code values used for identifying types defined in the O&M conceptual model (OGC 10-004r3 and ISO 19156:2011 Clause 8.2.2)
- Table 13 Properties of a Sensor entity
- Table 14 Direct relation between a Sensor entity and other entity types
- Table 15 List of some code values used for identifying types for the encodingType of the Sensor entity
- Table 16 Properties of an ObservedProperty entity
- Table 17 Direct relation between an ObservedProperty entity and other entity types
- Table 18 Properties of an Observation entity
- Table 19 Direct relation between an Observation entity and other entity types
- Table 20 Properties of a FeatureOfInterest entity
- Table 21 Direct relation between a FeatureOfInterest entity and other entity types
- Table 22 Built-in Filter Operators
- Table 23 Built-in Query Functions
- Table 24 Integrity constraints when creating an entity
- Table 25 Integrity constraints when deleting an entity
- Table 26 Properties of a MultiDatastream entity
- Table 27 Direct relation between a MultiDatastream entity and other entity types
- Table 28 Direct relation between an MultiDatastream's Observation entity and other entity types

Table of Requirements

- Requirement 1 datamodel/entity-control-information/common-control-information
- Requirement 2 datamodel/thing/properties
- Requirement 3 datamodel/thing/relations
- Requirement 4 datamodel/location/properties
- Requirement 5 datamodel/location/relations
- Requirement 6 datamodel/historical-location/properties
- Requirement 7 datamodel/historical-location/relations
- Requirement 8 create-update-delete/historical-location-auto-creation
- Requirement 9 datamodel/datastream/properties
- Requirement 10 datamodel/datastream/relations
- Requirement 11 datamodel/sensor/properties
- Requirement 12 datamodel/sensor/relations
- Requirement 13 datamodel/observed-property/properties
- Requirement 14 datamodel/observed-property/relations
- Requirement 15 datamodel/observation/properties
- Requirement 16 datamodel/observation/relations
- Requirement 17 datamodel/feature-of-interest/properties
- Requirement 18 datamodel/feature-of-interest/relations
- Requirement 19 resource-path/resource-path-to-entities
- Requirement 20 request-data/status-code
- Requirement 21 request-data/query-status-code
- Requirement 22 request-data/order
- Requirement 23 request-data/expand
- Requirement 24 request-data/select
- Requirement 25 request-data/orderby
- Requirement 26 request-data/top
- Requirement 27 request-data/skip
- Requirement 28 request-data/count
- Requirement 29 request-data/filter
- Requirement 30 request-data/built-in-filter-operations
- Requirement 31 request-data/built-in-query-functions
- Requirement 32 request-data/pagination
- Requirement 33 create-update-delete/create-entity

- Requirement 34 create-update-delete/link-to-existing-entities
- Requirement 35 create-update-delete/deep-insert
- Requirement 36 create-update-delete/deep-insert-status-code
- Requirement 37 create-update-delete/update-entity
- Requirement 38 create-update-delete/delete-entity
- Requirement 39 batch-request/batch-request
- Requirement 40 multi-datastream/properties
- Requirement 41 multi-datastream/relations
- Requirement 42 multi-datastream/constraints
- Requirement 43 data-array/data-array
- Requirement 44 create-observations-via-mqtt/observations-creation
- Requirement 45 receive-updates-via-mqtt/receive-updates
- Requirement 46 create-update-delete/historical-location-manual-creation
- Requirement 47 create-update-delete/update-entity-put
- Requirement 48 create-update-delete/update-entity-jsonpatch

Abstract

The OGC SensorThings API provides an open, geospatial-enabled and unified way to interconnect the internet of things (iot) devices, data, and applications over the web. At a high level the OGC SensorThings API provides two main functionalities and each function is handled by a part. The two parts are the sensing part and the tasking part. The sensing part provides a standard way to manage and retrieve observations and metadata from heterogeneous iot sensor systems. This document is version 1.1 and it is extending the first version of Sensing part.

Keywords

The following are keywords to be used by search engines and document catalogues.

ogcdoc, ogc document, iot, internet of things, sensor things, sensors, swe, sensor webs, sensor web enablement, sensor networks

Preface

The OGC SensorThings API provides an open, geospatial-enabled and unified way to interconnect the internet of things devices, data, and applications over the web. The OGC SensorThings API is an open standard, and that means it is non-proprietary, platform-independent, and perpetual royalty-free. Although it is a new standard, it builds on a rich set of proven-working and widely-adopted open standards, such as the web protocols and the ogc sensor web enablement (swe) standards, including the iso/ogc observation and measurement data model [ogc 10-004r3 and iso 19156:2011]. That also means the OGC SensorThings API is extensible and can be applied to not only simple but also complex use cases.

At a high level the OGC SensorThings API provides two main functionalities and each function is handled by a part. The two parts are the part i - sensing and the part ii - tasking. The sensing part provides a standard way to manage and retrieve observations and metadata from heterogeneous iot sensor systems. The tasking part provides a standard way for parameterizing - also called tasking - of task-able iot devices, such as sensors or actuators. The tasking part is planned as a future work activity and will be defined in a separate document as the part ii of the sensorthings api.

The sensing part provides functions similar to the ogc sensor observation service (sos) and the tasking part will provide functions similar to the ogc sensor planning service (sps). The main difference between the sensorthings api and the ogc sos and sps is that the sensorthings api is designed specifically for the resource-constrained iot devices and the web developer community. As a result, the sensorthings api follows the rest principles, the use of an efficient json encoding, the use of mqtt protocol, the use of the flexible oasis odata protocol and url conventions.

Attention is drawn to the possibility that some of the elements of this document may be the subject of patent rights. The open geospatial consortium shall not be held responsible for identifying any or all such patent rights.

recipients of this document are requested to submit, with their comments, notification of any relevant patent claims or other intellectual property rights of which they may be aware that might be infringed by any implementation of the standard set forth in this document, and to provide supporting documentation.

Changes in version 1.1

Version 1.1 of the SensorThings API is an update to version 1.0 that is (mostly) backwards compatible with version 1.0. Besides the many small clarifications, the main changes are:

- All entities (except for HistoricalLocation) now have a field of the type JSON Object. In version 1.0 such a field already existed for the Thing entity (named properties), and for the Observation entity (named parameters). These fields proved to be extremely useful for storing additional structured meta data used in many domains, that could also be used in filters. Now, all entities except for HistoricalLocation have such a very useful property, whereby in the Observation entity it retains the name parameters.
- The service root page now shows the requirements that the server implements and allows extensions to expose additional settings. This allows users to easily see exactly which extensions and optional features a server implements. The MQTT extension can now list the MQTT endpoints on the root page, so that a user can discover those endpoints.
- MQTT topics now must start with the version number of the specification. There were differences between server implementations, with some requiring the version number prefix and others not. This change will fix those incompatibilities from this version on.

The first two changes add extra fields to the JSON returned by the server and should not influence clients made for version 1.0, as most client will ignore any fields they do not know. The second change may cause some minor issues for some clients that are not using the version prefix in MQTT topics, but those clients would already have issues connecting to any server that does use the version prefix in MQTT topics.

Submitting organizations

The following organizations submitted this document to the open geospatial consortium (ogc):

University of Calgary, Canada

National Central University, Taiwan

Lockheed Martin, USA

AIST, Japan

FCU.GIS, Taiwan

ITRI, Taiwan

GeoConnections, Canada

Noblis, USA

Fraunhofer, Germany

Submitters

All questions regarding this submission should be directed to the editors or the submitters:

name	representing	ogc member
Steve Liang	University of Calgary, Canada / SensorUp Inc.	Yes
Tania Khalafbeigi	University of Calgary, Canada / SensorUp Inc.	Yes
Hylke van der Schaaf	Fraunhofer, Germany	Yes
Kyoungsook Kim	AIST, Japan	Yes
Thomas Schwab	Lockheed Martin	Yes
Jean Brodeur	NRCan/Canadian Geospatial Data Infrastructure	Yes
Marcus Alzona	Noblis	Yes

Chapter 1. Scope

The OGC SensorThings API provides an open standard-based and geospatial-enabled framework to interconnect the internet of things devices, data, and applications over the web.

Chapter 2. Conformance

Conformance with this standard shall be checked using all the relevant tests specified in annex a (normative) of this document. The framework, concepts, and methodology for testing, and the criteria to be achieved to claim conformance are specified in the ogc compliance testing policies and procedures and the ogc compliance testing web site1.

All requirements-classes and conformance-classes described in this document are owned by the standard(s) identified.

The following table list the requirements classes defined by this standard.

NOTE

The text in the *Requirements class id* and *Requirements* columns in the following table is the path fragment that, when appended to the URI: http://www.opengis.net/spec/iot_sensing/1.1/, provides the URI that can be used to unambiguously identify the requirement and the conformance class.

Requirements class id	Requirements	Description
req/datamodel/thing	req/datamodel/thing/propertiesreq/datamodel/thing/relations	Thing entity
req/datamodel/location	 req/datamodel/location/properties req/datamodel/location/relations 	Location entity
req/datamodel/historic al-location	 req/datamodel/historical-location/properties req/datamodel/historical-location/relations 	HistoricalLocation entity
req/datamodel/datastre am	 req/datamodel/datastream/properties req/datamodel/datastream/relations 	Datastream entity
req/datamodel/sensor	req/datamodel/sensor/propertiesreq/datamodel/sensor/relations	Sensor Entity
req/datamodel/observe d-property	 req/datamodel/observed-property/properties req/datamodel/observed-property/relations 	ObservedProperty entity
req/datamodel/observa tion	 req/datamodel/observation/properties req/datamodel/observation/relations 	Observation entity
req/datamodel/feature- of-interest	 req/datamodel/feature-of-interest/properties req/datamodel/feature-of-interest/relations 	FeatureOfInterest entity

Requirements class id	Requirements	Description
req/datamodel/entity- control-information	• req/datamodel/entity-control- information/common-control-information	Entities' common control information
req/resource-path	• req/resource-path/resource-path-to-entities	Addressing to the entities of the SensorThings API service
req/request-data	 req/request-data/order req/request-data/expand req/request-data/select req/request-data/status-code req/request-data/query-status-code req/request-data/orderby req/request-data/top req/request-data/skip req/request-data/count req/request-data/filter req/request-data/built-in-filter-operations req/request-data/built-in-query-functions req/request-data/pagination 	Requesting data with system query options
req/create-update-delete	 req/create-update-delete/create-entity req/create-update-delete/link-to-existing-entities req/create-update-delete/deep-insert req/create-update-delete/deep-insert-status-code req/create-update-delete/update-entity req/create-update-delete/delete-entity req/create-update-delete/historical-location-auto-creation req/create-update-delete/update-entity-put req/create-update-delete/update-entity-jsonpatch 	Creating, updating, and deleting entities

Requirements class id	Requirements	Description
req/batch-request	• req/batch-request/batch-request	Processing multiple requests with a single request
req/multi-datastream	 req/multi-datastream/properties req/multi-datastream/relations req/multi-datastream/constraints 	Handling complex observations with complex results, especially when the result is an array.
req/data-array	• req/data-array/data-array	Serving Observations with the efficient data array encoding
req/create- observations-via-mqtt	• req/create-observations-via- mqtt/observations-creation	creating observations through MQTT
req/receive-updates- via-mqtt	• req/receive-updates-via-mqtt/receive- updates	Receiving updates through MQTT

Chapter 3. References

The following normative documents contain provisions that, through reference in this text, constitute provisions of this document. For dated references, subsequent amendments to, or revisions of, any of these publications do not apply. For undated references, the latest edition of the normative document referred to applies.

- ISO 8601:2004 Data elements and interchange formats Information interchange Representation of dates and times.
- OGC 10-004r3 and ISO 19156:2011(E), OGC Abstract Specification Topic 20: Geographic information Observations and Measurements
- OASIS OData Version 4.0 Part 1: Protocol Plus Errata 02
- OASIS OData Version 4.0 Part 2: URL Conventions Plus Errata 02
- OASIS OData JSON Format Version 4.0 Plus Errata 02
- OASIS OData ABNF Construction Rules Errata 02
- RFC 2046, Multipurpose Internet Mail Extensions (MIME) Part Two: Media Types
- RFC 2616, Hypertext Transfer Protocol HTTP/1.1
- RFC 4627, the application/json Media Type for Javascript Object Notation (JSON), July 2006
- Unified Code for Units of Measure (UCUM) Version 1.9, April 2015

Chapter 4. Terms and Definitions

This document uses the terms defined in Sub-clause 5.3 of [OGC 06-121r8], which is based on the ISO/IEC Directives, Part 2, Rules for the structure and drafting of International Standards. In particular, the word "shall" (not "must") is the verb form used to indicate a requirement to be strictly followed to conform to this standard.

For the purposes of this document, the following additional terms and definitions apply.

4.1. Collection

Sets of Resources, which can be retrieved in whole or in part. [RFC5023]

4.2. Entity

Entities are instances of entity types. [OASIS OData Version 4.0 Part 1: Protocol Plus Errata 02]

Note: Thing, Sensor, Datastream, Observation are some example entity types of the OGC SensorThings API.

4.3. Entity sets

Entity sets are named collections of entities (e.g. Sensors is an entity set containing Sensor entities). An entity's key uniquely identifies the entity within an entity set. Entity sets provide entry points into an OGC SensorThings API service. [OASIS OData Version 4.0 Part 1: Protocol Plus Errata 02]

4.4. (Internet of) Thing

A thing is an object of the physical world (physical things) or the information world (virtual things) that is capable of being identified and integrated into communication networks. [ITU-T Y.2060]

4.5. Measurement

A set of operations having the object of determining the value of a quantity [OGC 10-004r3 / ISO 19156:2011]

4.6. Observation

Act of measuring or otherwise determining the value of a property [OGC 10-004r3 / ISO 19156:2011]

4.7. Observation Result

Estimate of the value of a property determined through a known observation procedure [OGC 10-004r3 / ISO 19156:2011]

4.8. Resource

A network-accessible data object or service identified by an URI, as defined in [RFC 2616]

4.9. **REST**

The Representational State Transfer (REST) style is an abstraction of the architectural elements within a distributed hypermedia system. REST focuses on the roles of components, the constraints upon their interaction with other components, and their interpretation of significant data elements. It encompasses the fundamental constraints upon components, connectors, and data that define the basis of the Web architecture, and thus the essence of its behavior as a network-based application. An API that conforms to the REST architectural principles/constraints is called a RESTful API.

4.10. Sensor

An entity capable of observing a phenomenon and returning an observed value. Type of observation procedure that provides the estimated value of an observed property at its output. [OGC 12-000]

Chapter 5. Conventions

This sections provides details and examples for any conventions used in the document. Examples of conventions are symbols, abbreviations, use of XML schema, or special notes regarding how to read the document.

5.1. Presentation of Requirements and Recommendations

Requirements are presented using the following style:

Req [number]	
<requirement text=""></requirement>	
<requirement id=""></requirement>	

<number> is a unique number within the document.

<requirement text> is the requirement itself. Normative verbs like SHALL are written in capitals.

The text at the bottom of the box <requirement id> is the path and it provides the URI of the requirement which can be used to unambiguously identify the requirement.

5.2. Identifiers

The normative provisions in this specification are denoted by the URI

http://www.opengis.net/spec/iot_sensing/1.1/

All requirements and conformance tests that appear in this document are denoted by partial URIs which are relative to this base.

Chapter 6. Symbols (and abbreviated terms)

API

Application Programming Interface

CS-W

Catalog Service Web CRUD::Create, Read, Update, and Delete

GML

Geography Markup Language

HTML

HyperText Markup Language

HTTP

Hypertext Transfer Protocol

IoT

Internet of Things

ISO

International Organization for Standardization

JSON

JavaScript Object Notation

OData

the Open Data Protocol

OGC

Open Geospatial Consortium

OWS

OGC Web Services

0&M

Observations and Measurements

REST

REpresentational State Transfer

SensorML

Sensor Model Language

SOS

Sensor Observation Service

SPS

Sensor Planning Service

SWE

Sensor Web Enablement

UCUM

Unified Code for Units of Measure

UML

Unified Modeling Language

WoT

Web of Things

XML

eXtensible Markup Language

Chapter 7. SensorThings API overview

7.1. Who should use the OGC SensorThings API

Organizations that need web-based platforms to manage, store, share, analyze IoT-based sensor observation data should use the OGC SensorThings API. The OGC SensorThings API simplifies and accelerates the development of IoT applications. Application developers can use this open standard to connect to various IoT devices and create innovative applications without worrying the daunting heterogeneous protocols of the different IoT devices, gateways and services. IoT device manufacturers can also use OGC SensorThings API as the API can be embedded within various IoT hardware and software platforms, so that the various IoT devices can effortlessly connect with the OGC standard-compliant servers around the world. In summary, the OGC SensorThings API is transforming the numerous disjointed IoT systems into a fully connected platform where complex tasks can be synchronized and performed.

7.2. Benefits of the OGC SensorThings API

In today's world, most IoT devices (e.g., sensors and actuators) have proprietary software interfaces defined by their manufacturers and used selectively. New APIs are often required and developed on an as-needed basis, often in an environment with resource limitations and associated risks. This situation requires significant investment on the part of developers for each new sensor or project involving multiple systems and on the part of the providers of sensors, gateways and portals or services where observations and measurements are required.

As a standardized data model and interface for sensors in the WoT and IoT2, the OGC SensorThings API offers the following benefits: (1) it permits the proliferation of new high value services with lower overhead of development and wider reach, (2) it lowers the risks, time and cost across a full IoT product cycle, and (3) it simplifies the connections between devices-to-devices and devices-to-applications.

7.3. SensorThings API Overview

The OGC SensorThings API data model consists of two parts: (1) the Sensing part and (2) the Tasking part. The Sensing part allows IoT devices and applications to CREATE, READ, UPDATE, and DELETE (i.e., HTTP POST, GET, PATCH, and DELETE) IoT data and metadata in a SensorThings service.

The Sensing part is designed based on the ISO/OGC Observation and Measurement (O&M) model [OGC 10-004r3 and ISO 19156:2011]. The key to the model is that an Observation is modeled as an act that produces a result whose value is an estimate of a property of the observation target or FeatureOfInterest. An Observation instance is classified by its event time (e.g., resultTime and phenonmenonTime), FeatureOfInterest, ObservedProperty, and the procedure used (often a Sensor). Moreover, Things are also modeled in the SensorThings API, and its definition follows the ITU-T definition: "an object of the physical world (physical things) or the information world (virtual things) that is capable of being identified and integrated into communication networks" [ITU-T Y.2060].

The geographical Locations of Things are useful in almost every application and as a result are

included as well. For the Things whose location changed, the HistoricalLocations entities offer the history of the Thing's locations. A Thing also can have multiple Datastreams. A Datastream is a collection of Observations grouped by the same ObservedProperty and Sensor. An Observation is an event performed by a Sensor that produces a result whose value is an estimate of an ObservedProperty of the FeatureOfInterest. Details of each above described entity are provided in Chapter 8.

7.4. SensorThings API and ISO/OGC Observations and Measurements

Managing and retrieving observations and metadata from IoT sensor systems is one of the most common use cases. As a result, SensorThings API's sensing part is designed based on the ISO/OGC Observation and Measurement (O&M) model [OGC 10-004r3 and ISO 19156:2011]. O&M defines models for the exchange of information describing observation acts, their results as well as the feature involved in sampling when making observations.

SensorThings API defines eight entities for the IoT sensing applications. base lists each component and its relationship with O&M. Low-cost and simple sensors are key enablers for the vision of IoT. As a result, SensorThings API uses the term of Sensor to describe the procedure that is used in making an Observation, instead of using O&M's term of procedure.

Table 1. SensorThings API Sensing entities and equivalent concepts in O&M 2.0

SensorThings API Entities	O&M 2.0 Concepts
Thing (and Locations, HistoricalLocations)	-
Datastream	-
Sensor	Procedure
Observation	Observation
ObservedProperty	Observed Property
FeatureOfInterest	Feature-Of-Interest

7.5. SensorThings API and OASIS OData

SensorThings API follows OData's specification for requesting entities. That means the entity control information, resource path usages, query options, the relevant JSON encodings, and batch-processing request follow OData 4.0. By using OData's standard ways for requesting entities, developers who are familiar with OData can create SensorThings applications easily. However, SensorThings API does not follow the OData Common Schema Definition Language and as a result does not follow its metadata service entity model. Thus, SensorThings API should not be seen as an OData compliant API. SensorThings API's future work will explore possible harmonization between SensorThings API and OData.

7.6. SensorThings API and OGC Key-Value Pair (KVP) Encodings

Please note that SensorThings API's Key-Value Pair (KVP) encoding is different from many existing OGC service implementation standards, such as SOS or Web Map Service (WMS). The main reason is that OData offers a complete set of KVP encodings (see Clause 9.3.3.6) that is designed specifically for RESTful web services, while OGC baseline currently does not have common KVP encodings for the RESTful binding. As a result, OGC SensorThings API version 1.1 chooses to use OData KVP encodings only. It is our future work to support OGC KVP encodings as an extension once a common OGC RESTful binding is available.

7.7. SensorThings API and Security

As things in the Internet of Things are connected to the network. Such ubiquitous network connectivity results in significant security threats. In the IoT reference model defined by ITU-T [ITU-T Y.2060] IoT security capabilities are not an independent layer but must be associated with all layers. The following figure show the ITU-T IoT reference model. The reference model has four layers, namely (1) Applications Layer, (2) Service Support and Application Support Layer, (3) Network Layer, and (4) Device Layer. And security capabilities are a cross-layer component that is associated with the four layers.

Based on the IoT reference model, SensorThings API falls into the scope of the Service Support and Application Support Layer and the security issues should be addressed by the cross-cutting security capabilities. As a result, SensorThings API does not define specific security capabilities. Instead SensorThings API is designed to leverage the existing and future IoT security capabilities.

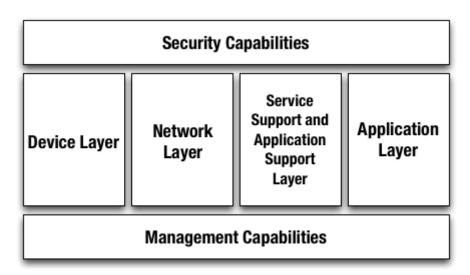


Figure 1. IoT Reference Model (adapted from [ITU-T Y.2060])

A service instance that implements security related extensions can notify clients of this by way of the serverSettings section of the document returned at the service root URI, as described in section Section 9.2.1. Security related extensions can also use this section to announce any security requirements to the clients.

Chapter 8. The SensorThings API Sensing Entities

This chapter describes the SensorThings API data model. All data model requirements classes are grouped in the following requirements class:

Requirements Class		
http://www.opengis.net/spec/iot_sensing/1.0/req/datamodel		
Target Type	Web Service	
Requirements class	http://www.opengis.net/spec/iot_sensing/1.0/req/datamodel/entity-control-information	
Requirements class	http://www.opengis.net/spec/iot_sensing/1.0/req/datamodel/thing	
Requirements class	http://www.opengis.net/spec/iot_sensing/1.0/req/datamodel/location	
Requirements class	http://www.opengis.net/spec/iot_sensing/1.0/req/datamodel/historical-location	
Requirements class	http://www.opengis.net/spec/iot_sensing/1.0/req/datamodel/datastream	
Requirements class	http://www.opengis.net/spec/iot_sensing/1.0/req/datamodel/sensor	
Requirements class	http://www.opengis.net/spec/iot_sensing/1.0/req/datamodel/observed-property	
Requirements class	http://www.opengis.net/spec/iot_sensing/1.0/req/datamodel/observation	
Requirements class	http://www.opengis.net/spec/iot_sensing/1.0/req/datamodel/feature-of-interest	

8.1. Common Control Information

Requirements Class	
http://www.opengis.net/spec/iot_sensing/1.1/req/datamodel/entity-control-information	
Target Type	Web Service

Requirements Class	
Requirement	http://www.opengis.net/spec/iot_sensing/1.1/req/datamodel/entity-control-information/common-control-information

Req 1: datamodel/entity-control-information/common-control-information

Each entity SHALL have the following common control information listed in Table 2.

http://www.opengis.net/spec/iot_sensing/1.1/req/datamodel/entity-control-information/common-control-information

In SensorThings control information is represented as annotations whose names start with iot followed by a dot (.). Annotations are name/value pairs that have a dot (.) as part of the name.

When annotating a name/value pair for which the value is represented as a JSON object, each annotation is placed within the object and represented as a single name/value pair. In SensorThings the name always starts with the "at" sign (@), followed by the namespace iot, followed by a dot (.), followed by the name of the term (e.g., "@iot.id":1).

When annotating a name/value pair for which the value is represented as a JSON array or primitive value, each annotation that applies to this name/value pair is placed next to the annotated name/value pair and represented as a single name/value pair. The name is the same as the name of the name/value pair being annotated, followed by the "at" sign (@), followed by the namespace iot, followed by dot (.), followed by the name of the term. (e.g., "Locations@iot.navigationLink": "http://example.org/v1.1/Things(1)/Locations")

Table 2. Common control information

Name	Definition	Data type	Multiplicity and use
id	id is the system-generated identifier of an entity. id is unique among the entities of the same entity type in a SensorThings service.		One (mandatory)
selfLink	selfLink is the absolute URL of an entity that is unique among all other entities.	URL	One (mandatory)
navigationLink	navigationLink is the relative or absolute URL that retrieves content of related entities.	URL	One-to-many (mandatory)

8.2. The Sensing Entities

The SensorThings API Sensing part's Entities are depicted in Figure 2.

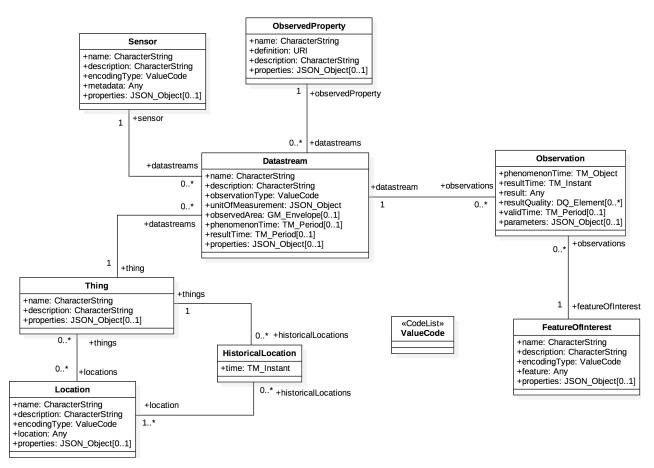


Figure 2. Sensing Entities

In this section, we explain the properties in each entity type and the direct relation to the other entity types. In addition, for each entity type, we show an example of the associated JSON encoding.

8.2.1. Thing

Requirements Class		
http://www.opengis.net/spec/iot_sensing/1.1/req/datamodel/thing		
Target Type	Web Service	
Requirement	http://www.opengis.net/spec/iot_sensing/1.1/req/datamodel/thing/properties	
Requirement	http://www.opengis.net/spec/iot_sensing/1.1/req/datamodel/thing/relations	
Dependency	http://www.opengis.net/spec/iot_sensing/1.1/req/datamodel/entity-control-information/common-control-information	

The OGC SensorThings API follows the ITU-T definition, *i.e.*, with regard to the Internet of Things, a thing is an object of the physical world (physical things) or the information world (virtual things) that is capable of being identified and integrated into communication networks [ITU-T Y.2060].

Req 2: datamodel/thing/properties

Each Thing entity SHALL have the mandatory properties and MAY have the optional properties listed in Table 3.

http://www.opengis.net/spec/iot_sensing/1.1/req/datamodel/thing/properties

Table 3. Properties of a Thing entity

Name	Definition	Data type	Multiplicity and use
name	A property provides a label for Thing entity, commonly a descriptive name.	CharacterString	One (mandatory)
description	This is a short description of the corresponding Thing entity.	CharacterString	One (mandatory)
properties	A JSON Object containing user-annotated properties as key-value pairs.	JSON Object	Zero-to-one

Req 3: datamodel/thing/relations

Each Thing entity SHALL have the direct relation between a Thing entity and other entity types listed in Table 4.

http://www.opengis.net/spec/iot_sensing/1.1/req/datamodel/thing/relations

Table 4. Direct relation between a Thing entity and other entity types

Entity type	Relation	Description
Location	Many optional to many optional	The Location entity locates the Thing. Multiple Things MAY be located at the same Location. A Thing MAY not have a Location. A Thing SHOULD have only one Location. However, in some complex use cases, a Thing MAY have more than one Location representations. In such case, the Thing MAY have more than one Locations. These Locations SHALL have different encodingTypes and the encodingTypes SHOULD be in different spaces (e.g., one encodingType in Geometrical space and one encodingType in Topological space).
HistoricalLocation	One mandatory to many optional	A Thing has zero-to-many HistoricalLocations. A HistoricalLocation has one-and-only-one Thing.

Entity type	Relation	Description
Datastream	One mandatory to many optional	A Thing MAY have zero-to-many Datastreams.

Example 1 an example of a Thing entity:

```
{
   "@iot.id": 1,
   "@iot.selfLink": "http://example.org/v1.1/Things(1)",
   "Locations@iot.navigationLink": "Things(1)/Locations",
   "Datastreams@iot.navigationLink": "Things(1)/Datastreams",
   "HistoricalLocations@iot.navigationLink": "Things(1)/HistoricalLocations",

   "name": "Oven",
   "description": "This thing is an oven.",
   "properties": {
      "owner": "Noah Liang",
      "color": "Black"
   }
}
```

8.2.2. Location

Requirements Class		
http://www.opengis.net/spec/iot_sensing/1.1/req/datamodel/location		
Target Type	Web Service	
Requirement	http://www.opengis.net/spec/iot_sensing/1.1/req/datamodel/location/properties	
Requirement	http://www.opengis.net/spec/iot_sensing/1.1/req/datamodel/location/relations	
Dependency	http://www.opengis.net/spec/iot_sensing/1.1/req/datamodel/entity-control-information/common-control-information	

The Location entity locates the Thing or the Things it associated with. A Thing's Location entity is defined as the last known location of the Thing.

A Thing's Location may be identical to the Thing's Observations' FeatureOfInterest. In the context of the IoT, the principle location of interest is usually associated with the location of the Thing, especially for *in-situ* sensing applications. For example, the location of interest of a wifi-connected thermostat should be the building or the room in which the smart thermostat is located. And the FeatureOfInterest of the Observations made by the thermostat (e.g., room temperature readings)

should also be the building or the room. In this case, the content of the smart thermostat's location should be the same as the content of the temperature readings' feature of interest.

However, the ultimate location of interest of a Thing is not always the location of the Thing (e.g., in the case of remote sensing). In those use cases, the content of a Thing's Location is different from the content of the FeatureOfInterest of the Thing's Observations. Section 7.1.4 of [OGC 10-004r3 and ISO 19156:2011] provides a detailed explanation of observation location.

Req 4: datamodel/location/properties

Each Location entity SHALL have the mandatory properties listed in Table 5.

http://www.opengis.net/spec/iot_sensing/1.1/req/datamodel/location/properties

Table 5. Properties of a Location entity

Name	Definition	Data type	Multiplicity and use
name	A property provides a label for Location entity, commonly a descriptive name.	CharacterString	One (mandatory)
description	The description about the Location.	CharacterString	One (mandatory)
encodingType	The encoding type of the Location property. Its value is one of the ValueCode enumeration (see Table 7).	ValueCode	One (mandatory)
location	The location type is defined by encodingType.	Any (i.e., the type is depending on the value of the encodingType)	
properties	A JSON Object containing user-annotated properties as key-value pairs.	JSON Object	Zero-to-one

Req 5: datamodel/location/relations

Each Location entity SHALL have the direct relation between a Location entity and other entity types listed in Table 6.

http://www.opengis.net/spec/iot_sensing/1.1/req/datamodel/location/relations

Table 6. Direct relation between a Location entity and other entity types

Entity type	Relation	Description
Thing		Multiple Things MAY locate at the same Location. A Thing MAY not have a Location.
HistoricalLocation		A Location can have zero-to-many HistoricalLocations. One HistoricalLocation SHALL have one or many Locations.

Example 2 an example of a Location entity:

```
{
  "@iot.id": 1,
  "@iot.selfLink": "http://example.org/v1.1/Locations(1)",
  "Things@iot.navigationLink": "Locations(1)/Things",
  "HistoricalLocations@iot.navigationLink": "Locations(1)/HistoricalLocations",
  "name": "CCIT",
  "description": "Calgary Center for Innvative Technologies",
  "encodingType": "application/geo+json",
  "location": {
    "type": "Feature",
    "geometry":{
      "type": "Point",
      "coordinates": [-114.06,51.05]
    }
 }
}
```

Table 7. List of some code values used for identifying types for the encodingType of the Location and FeatureOfInterest entity

Location encodingType	ValueCode Value
GeoJSON	application/geo+json

A thing can be geo-referenced in different spaces. For example, for some applications it is more suitable to use a topological space model (e.g., IndoorGML) to describe an indoor things' location rather than using a geographic space model (e.g., GeoJSON). Currently GeoJSON is the only Location encodingType of the SensorThings API. In the future we expect to extend SensorThings API's capabilities by adding additional encodingType to the code values listed in the above table. For example, one potential new Location encodingType can be a JSON encoding for IndoorGML.

8.2.3. Historical Location

Requirements Class

http://www.opengis.net/spec/iot_sensing/1.1/req/datamodel/historical-location

Requirements Class		
Target Type	Web Service	
Requirement	http://www.opengis.net/spec/iot_sensing/1.1/req/datamodel/historical-location/properties	
Requirement	http://www.opengis.net/spec/iot_sensing/1.1/req/datamodel/historical-location/relations	
Requirement	http://www.opengis.net/spec/iot_sensing/1.1/req/create-update-delete/historical-location-auto-creation	
Dependency	http://www.opengis.net/spec/iot_sensing/1.1/req/datamodel/entity-control-information/common-control-information	

A Thing's HistoricalLocation entity set provides the times of the current (*i.e.*, last known) and previous locations of the Thing.

Req 6: datamodel/historical-location/properties

Each HistoricalLocation entity SHALL have the mandatory properties and MAY have the optional properties listed in Table 8.

 $http://www.opengis.net/spec/iot_sensing/1.1/req/datamodel/historical-location/properties$

Req 7: datamodel/historical-location/relations

Each HistoricalLocation entity SHALL have the direct relation between a HistoricalLocation entity and other entity types listed in Table 9.

http://www.opengis.net/spec/iot_sensing/1.1/req/datamodel/historical-location/relations

Req 8: create-update-delete/historical-location-auto-creation

When a Thing has a new Location, a new HistoricalLocation SHALL be created and added to the Thing automatically by the service. The current Location of the Thing SHALL only be added to this autogenerated HistoricalLocation automatically by the service, and SHALL not be created as HistoricalLocation directly by user.

http://www.opengis.net/spec/iot_sensing/1.1/req/create-update-delete/historical-location-autocreation

The HistoricalLocation can also be created, updated and deleted. One use case is to migrate

historical observation data from an existing observation data management system to a SensorThings API system. Another use case is to track the Location of a Thing, when a permanent network connection is not available. If the Location of a Thing is changed at a later time, when a network connection is available again, then the auto-generated Time of the HistoricalLocation entity would not relect the time when the Thing was actually at the set Location, but only the time at which the change was sent to the server. To resolve this, the Location of a Thing can also be changed by adding a HistoricalLocation. If the time of a manually created HistoricalLocation is later than the time of all existing HistoricalLocations, then the Location of the Thing is updated to the Location of this manually created HistoricalLocation.

Req 46: create-update-delete/historical-location-manual-creation

When a user directly adds new HistoricalLocation, and the time of this new HistoricalLocation is later than the latest HistoricalLocation for the Thing, then the Locations of the Thing are changed to the Locations of this new HistoricalLocation.

http://www.opengis.net/spec/iot_sensing/1.0/req/create-update-delete/historical-location-manual-creation

Table 8. Properties of a HistoricalLocation entity

Name	Definition	Data type	Multiplicity and use
time	The time when the Thing is known at the Location.	TM_Instant (ISO-8601 Time String)	

Table 9. Direct relation between an HistoricalLocation entity and other entity types

Entity type	Relation	Description
Location	Many optional to many mandatory	A Location can have zero-to-many HistoricalLocations. One HistoricalLocation SHALL have one or many Locations.
Thing	Many optional to one mandatory	A HistoricalLocation has one-and-only-one Thing. One Thing MAY have zero-to-many HistoricalLocations.

```
{
  "value": [
      "@iot.id": 1,
      "@iot.selfLink": "http://example.org/v1.1/HistoricalLocations(1)",
      "Locations@iot.navigationLink": "HistoricalLocations(1)/Locations",
      "Thing@iot.navigationLink": "HistoricalLocations(1)/Thing",
      "time": "2015-01-25T12:00:00-07:00"
   },
      "@iot.id": 2,
      "@iot.selfLink": "http://example.org/v1.1/HistoricalLocations(2)",
      "Locations@iot.navigationLink": "HistoricalLocations(2)/Locations",
      "Thing@iot.navigationLink": "HistoricalLocations(2)/Thing",
      "time": "2015-01-25T13:00:00-07:00"
    }
 ],
"@iot.nextLink": "http://example.org/v1.1/Things(1)/HistoricalLocations?$skip=2&$top=2"
```

8.2.4. Datastream

Requirements Class		
http://www.opengis.net/spec/iot_sensing/1.1/req/datamodel/datastream		
Target Type	Web Service	
Requirement	http://www.opengis.net/spec/iot_sensing/1.1/req/datamodel/datastream/properties	
Requirement	http://www.opengis.net/spec/iot_sensing/1.1/req/datamodel/datastream/re lations	
Dependency	http://www.opengis.net/spec/iot_sensing/1.1/req/datamodel/entity-control-information/common-control-information	
Dependency	urn:iso:dis:iso:19156:clause:8.2.2	

A Datastream groups a collection of Observations measuring the same ObservedProperty and produced by the same Sensor.

```
Req 9: datamodel/datastream/properties
```

Each Datastream entity SHALL have the mandatory properties and MAY have the optional properties listed in Table 10.

http://www.opengis.net/spec/iot_sensing/1.1/req/datamodel/datastream/properties

Req 10: datamodel/datastream/relations

Each Datastream entity SHALL have the direct relation between a Datastream entity and other entity types listed in Table 11.

http://www.opengis.net/spec/iot_sensing/1.1/req/datamodel/datastream/relations

Table 10. Properties of a Datastream entity

Name	Definition	Data type	Multiplicity and use
name	A property provides a label for Datastream entity, commonly a descriptive name.	CharacterString	One (mandatory)
description	The description of the Datastream entity.	CharacterString	One (mandatory)
unitOfMeasureme nt	A JSON Object containing three key-value pairs. The name property presents the full name of the unitOfMeasurement; the symbol property shows the textual form of the unit symbol; and the definition contains the URI defining the unitOfMeasurement. The values of these properties SHOULD follow the Unified Code for Unit of Measure (UCUM).	JSON Object	One (mandatory) Note: When a Datastream does not have a unit of measuremen t (e.g., a OM_TruthOb servation type), the correspondin g unitOfMeasu rement properties SHALL have null values.
observationType	The type of Observation (with unique result type), which is used by the service to encode observations.		One (mandatory)

Name	Definition Data type		Multiplicity and use
properties	A JSON Object containing user-annotated properties as key-value pairs.	JSON Object	Zero-to-one
observedArea	The spatial bounding box of the spatial extent of all FeaturesOfInterest that belong to the Observations associated with this Datastream.	(GeoJSON	Zero-to-one (optional)
phenomenonTime	The temporal interval of the phenomenon times of all observations belonging to this Datastream.		Zero-to-one (optional)
resultTime	The temporal interval of the result times of all observations belonging to this Datastream.		Zero-to-one (optional)

Table 11. Direct relation between a Datastream entity and other entity types

Entity type	Relation	Description
Thing	Many optional to one mandatory	A Thing has zero-to-many Datastreams. A Datastream entity SHALL only link to a Thing as a collection of Observations.
Sensor	Many optional to one mandatory	The Observations in a Datastream are performed by one- and-only-one Sensor. One Sensor MAY produce zero-to- many Observations in different Datastreams.
ObservedProperty	Many optional to one mandatory	The Observations of a Datastream SHALL observe the same ObservedProperty. The Observations of different Datastreams MAY observe the same ObservedProperty.
Observation	One mandatory to many optional	A Datastream has zero-to-many Observations. One Observation SHALL occur in one-and-only-one Datastream.

```
{
  "@iot.id": 1,
  "@iot.selfLink": "http://example.org/v1.1/Datastreams(1)",
  "Thing@iot.navigationLink": "HistoricalLocations(1)/Thing",
  "Sensor@iot.navigationLink": "Datastreams(1)/Sensor",
  "ObservedProperty@iot.navigationLink": "Datastreams(1)/ObservedProperty",
  "Observations@iot.navigationLink": "Datastreams(1)/Observations",
  "name": "oven temperature",
  "description": "This is a datastream measuring the air temperature in an oven.",
  "unitOfMeasurement": {
    "name": "degree Celsius",
    "symbol": "°C",
    "definition": "http://unitsofmeasure.org/ucum.html#para-30"
 },
  "observationType": "http://www.opengis.net/def/observationType/OGC-
OM/2.0/OM_Measurement",
  "observedArea": {
    "type": "Polygon",
    "coordinates": [[[100,0],[101,0],[101,1],[100,1],[100,0]]]
 },
  "phenomenonTime": "2014-03-01T13:00:00Z/2015-05-11T15:30:00Z",
  "resultTime": "2014-03-01T13:00:00Z/2015-05-11T15:30:00Z"
}
```

The observationType defines the result types for specialized observations [OGC 10-004r3 and ISO 19156:2011 Table 3]. The following table shows some of the valueCodes that maps the UML classes in O&M v2.0 [OGC 10-004r3 and ISO 19156:2011] to observationType names and observation result types.

Table 12. List of some code values used for identifying types defined in the O&M conceptual model (OGC 10-004r3 and ISO 19156:2011 Clause 8.2.2)

O&M 2.0	Value Code Value (observationType names)	Content of result
OM_CategoryObservation	http://www.opengis.net/def/observationType/OGC-OM/2.0/OM_CategoryObservation	URI
OM_CountObservation	http://www.opengis.net/def/observationType/OGC-OM/2.0/OM_CountObservation	integer
OM_Measurement	http://www.opengis.net/def/observationType/OGC-OM/2.0/OM_Measurement	double
OM_Observation	http://www.opengis.net/def/observationType/OGC-OM/2.0/OM_Observation	Any

O&M 2.0	Value Code Value (observationType names)	Content of result
OM_TruthObservation	http://www.opengis.net/def/observationType/OGC-OM/2.0/OM_TruthObservation	boolean

8.2.5. Sensor

Requirements Class			
http://www.opengis.	http://www.opengis.net/spec/iot_sensing/1.1/req/datamodel/sensor		
Target Type	Web Service		
Requirement	http://www.opengis.net/spec/iot_sensing/1.1/req/datamodel/sensor/proper ties		
Requirement	http://www.opengis.net/spec/iot_sensing/1.1/req/datamodel/sensor/relations		
Dependency	http://www.opengis.net/spec/iot_sensing/1.1/req/datamodel/entity-control-information/common-control-information		

A Sensor is an instrument that observes a property or phenomenon with the goal of producing an estimate of the value of the property3.

Req 11: datamodel/sensor/properties

Each Sensor entity SHALL have the mandatory properties and MAY have the optional properties listed in Table 13.

http://www.opengis.net/spec/iot_sensing/1.1/req/datamodel/sensor/properties

Req 12: datamodel/sensor/relations

Each Sensor entity SHALL have the direct relation between a Sensor entity and other entity types listed in Table 14.

http://www.opengis.net/spec/iot_sensing/1.1/req/datamodel/sensor/relations

Table 13. Properties of a Sensor entity

Name	Definition	Data type	Multiplicity and use
name	A property provides a label for Sensor entity, commonly a descriptive name.	CharacterString	One (mandatory)
description	The description of the Sensor entity.	CharacterString	One (mandatory)
encodingType	The encoding type of the metadata property. Its value is one of the ValueCode enumeration (see Table 15 for the available ValueCode).	ValueCode	One (mandatory)
metadata	The detailed description of the Sensor or system. The metadata type is defined by encodingType.		
properties	A JSON Object containing user-annotated properties as key-value pairs.	JSON Object	Zero-to-one

Table 14. Direct relation between a Sensor entity and other entity types

Entity type	Relation	Description
Datastream	One mandatory to many optional	The Observations of a Datastream are measured with the same Sensor. One Sensor MAY produce zero-to-many Observations in different Datastreams.

Table 15. List of some code values used for identifying types for the encodingType of the Sensor entity

Sensor encodingType	ValueCode Value
PDF	application/pdf
SensorML	http://www.opengis.net/doc/IS/SensorML/2.0
HTML	text/html

The Sensor encodingType allows clients to know how to interpret metadata's value. Currently SensorThings API defines three common Sensor metadata encodingTypes. Most sensor manufacturers provide their sensor datasheets in a PDF format. As a result, PDF is a Sensor encodingType supported by SensorThings API. The second Sensor encodingType is SensorML. Lastly, some sensor datasheets are HTML documents rather than PDFs. Other encodingTypes are permitted (e.g. text/plain). Note that the metadata property may contain either a URL to metadata content (e.g. an https://, ftp://, etc. link to a PDF, SensorML, or HTML document) or the metadata content itself (in the case of text/plain or other encodingTypes that can be represented as valid JSON). It is up to clients to perform string parsing necessary to properly handle metadata content.

```
"@iot.id": 1,
   "@iot.selfLink": "http://example.org/v1.1/Sensors(1)",
   "Datastreams@iot.navigationLink": "Sensors(1)/Datastreams",

"name": "TMP36",
   "description": "TMP36 - Analog Temperature sensor",
   "encodingType": "application/pdf",
   "metadata": "http://example.org/TMP35_36_37.pdf"
}
```

8.2.6. ObservedProperty

Requirements Class	
http://www.opengis.net/spec/iot_sensing/1.1/req/datamodel/observed-property	
Target Type	Web Service
Requirement	http://www.opengis.net/spec/iot_sensing/1.1/req/datamodel/observed-property/properties
Requirement	http://www.opengis.net/spec/iot_sensing/1.1/req/datamodel/observed-property/relations
Dependency	http://www.opengis.net/spec/iot_sensing/1.1/req/datamodel/entity-control-information/common-control-information

An ObservedProperty specifies the phenomenon of an Observation.

Req 13: datamodel/observed-property/properties

Each ObservedProperty entity SHALL have the mandatory properties and MAY have the optional properties listed in Table 16.

http://www.opengis.net/spec/iot_sensing/1.1/req/datamodel/observed-property/properties

Req 14: datamodel/observed-property/relations

Each ObservedProperty entity SHALL have the direct relation between a ObservedProperty entity and other entity types listed in Table 17.

http://www.opengis.net/spec/iot_sensing/1.1/req/datamodel/observed-property/relations

Table 16. Properties of an ObservedProperty entity

Name	Definition	Data type	Multiplicity and use
name	A property provides a label for ObservedProperty entity, commonly a descriptive name.	CharacterString	One (mandatory)
definition	The URI of the ObservedProperty. Dereferencing this URI SHOULD result in a representation of the definition of the ObservedProperty.	URI	One (mandatory)
description	A description about the ObservedProperty.	CharacterString	One (mandatory)
properties	A JSON Object containing user-annotated properties as key-value pairs.	JSON Object	Zero-to-one

Table 17. Direct relation between an ObservedProperty entity and other entity types

Entity type	Relation	Description
Datastream		The Observations of a Datastream observe the same ObservedProperty. The Observations of different Datastreams MAY observe the same ObservedProperty.

Example 6: an example ObservedProperty entity

8.2.7. Observation

Requirements Class

http://www.opengis.net/spec/iot_sensing/1.1/req/datamodel/observation

Requirements Class	
Target Type	Web Service
Requirement	http://www.opengis.net/spec/iot_sensing/1.1/req/datamodel/observation/properties
Requirement	http://www.opengis.net/spec/iot_sensing/1.1/req/datamodel/observation/relations
Dependency	http://www.opengis.net/spec/iot_sensing/1.1/req/datamodel/entity-control-information/common-control-information
Dependency	urn:iso:dis:iso:19156:clause:7.2.2

An Observation is the act of measuring or otherwise determining the value of a property [OGC 10-004r3 and ISO 19156:2011]

Req 15: datamodel/observation/properties

Each Observation entity SHALL have the mandatory properties and MAY have the optional properties listed in Table 18.

 $http://www.opengis.net/spec/iot_sensing/1.1/req/datamodel/observation/properties$

Req 16: datamodel/observation/relations

Each Observation entity SHALL have the direct relation between an Observation entity and other entity types listed in Table 19.

http://www.opengis.net/spec/iot_sensing/1.1/req/datamodel/observation/relations

Table 18. Properties of an Observation entity

Name	Definition	Data type	Multiplicity and use
phenomenonTime	The time instant or period of when the Observation happens. Note: Many resource-constrained sensing devices do not have a clock. As a result, a client may omit phenonmenonTime when POST new Observations, even though phenonmenonTime is a mandatory property. When a SensorThings service receives a POST Observations without phenonmenonTime, the service SHALL assign the current server time to the value of the phenomenonTime.	TM_Object (ISO 8601 Time string or Time Interval string (e.g., 2010-12-23T10:20:00.00-07:00/2010-12-23T12:20:00.00-07:00))	
result	The estimated value of an ObservedProperty from the Observation.	Any (depends on the observationType defined in the associated Datastream)	One (mandatory)
resultTime	The time of the Observation's result was generated. Note: Many resource-constrained sensing devices do not have a clock. As a result, a client may omit resultTime when POST new Observations, even though resultTime is a mandatory property. When a SensorThings service receives a POST Observations without resultTime, the service SHALL assign a null value to the resultTime.	TM_Instant (ISO 8601 Time string)	One (mandatory)
resultQuality	Describes the quality of the result.	DQ_Element	Zero-to-many
validTime	The time period during which the result may be used.	TM_Period (ISO 8601 Time Interval string)	Zero-to-one
parameters	Key-value pairs showing the environmental conditions during measurement.	JSON Object	Zero-to-One

Table 19. Direct relation between an Observation entity and other entity types

Entity type	Relation	Description
Datastream	Many optional to one mandatory	A Datastream can have zero-to-many Observations. One Observation SHALL occur in one-and-only-one Datastream.
FeatureOfInterest	Many optional to one mandatory	An Observation observes on one-and-only-one FeatureOfInterest. One FeatureOfInterest could be observed by zero-to-many Observations.

Example 7 An Observation entity example - The following example shows an Observation whose Datastream has an ObservationType of OM_Measurement. A result's data type is defined by the observationType.

```
"@iot.id": 1,
    "@iot.selfLink": "http://example.org/v1.1/Observations(1)",
    "FeatureOfInterest@iot.navigationLink": "Observations(1)/FeatureOfInterest",
    "Datastream@iot.navigationLink":"Observations(1)/Datastream",

"phenomenonTime": "2014-12-31T11:59:59.00+08:00",
    "resultTime": "2014-12-31T11:59:59.00+08:00",
    "result": 70.4
}
```

8.2.8. FeatureOfInterest

Requirements Clas	ss
http://www.opengis.net/spec/iot_sensing/1.1/req/datamodel/feature-of-interest	
Target Type	Web Service
Requirement	http://www.opengis.net/spec/iot_sensing/1.1/req/datamodel/feature-of-interest/properties
Requirement	http://www.opengis.net/spec/iot_sensing/1.1/req/datamodel/feature-of-interest/relations
Dependency	http://www.opengis.net/spec/iot_sensing/1.1/req/datamodel/entity-control-information/common-control-information

An Observation results in a value being assigned to a phenomenon. The phenomenon is a property of a feature, the latter being the FeatureOfInterest of the Observation [OGC and ISO 19156:2011]. In the context of the Internet of Things, many Observations' FeatureOfInterest can be the Location of the Thing. For example, the FeatureOfInterest of a wifi-connect thermostat can be the Location of

the thermostat (*i.e.*, the living room where the thermostat is located in). In the case of remote sensing, the FeatureOfInterest can be the geographical area or volume that is being sensed.

Req 17: datamodel/feature-of-interest/properties

Each FeatureOfInterest entity SHALL have the mandatory properties listed in Table 20.

 $http://www.opengis.net/spec/iot_sensing/1.1/req/datamodel/feature-of-interest/properties$

Reg 18: datamodel/feature-of-interest/relations

Each FeatureOfInterest entity SHALL have the direct relation between a FeatureOfInterest entity and other entity types listed in Table 21.

http://www.opengis.net/spec/iot_sensing/1.1/req/datamodel/feature-of-interest/relations

Table 20. Properties of a FeatureOfInterest entity

Name	Definition	Data type	Multiplicity and use
name	A property provides a label for FeatureOfInterest entity, commonly a descriptive name.	CharacterString	One (mandatory)
description	The description about the FeatureOfInterest.	CharacterString	One (mandatory)
encodingType	The encoding type of the feature property. Its value is one of the ValueCode enumeration (see Table 7 for the available ValueCode).	ValueCode	One (mandatory)
feature	The detailed description of the feature. The data type is defined by encodingType.	Any	One (mandatory)
properties	A JSON Object containing user-annotated properties as key-value pairs.	JSON Object	Zero-to-one

Table 21. Direct relation between a FeatureOfInterest entity and other entity types

Entity type	Relation	Description
Observation	One mandatory to many optional	An Observation observes on one-and-only-one FeatureOfInterest. One FeatureOfInterest could be observed by zero-to-many Observations.

Example 8: an example of a FeatureOfInterest entity

```
{
  "@iot.id": 1,
  "@iot.selfLink": "http://example.org/v1.1/FeaturesOfInterest(1)",
  "Observations@iot.navigationLink": "FeaturesOfInterest(1)/Observations",

  "name": "Weather Station YYC.",
  "description": "This is a weather station located at the Calgary Airport.",
  "encodingType": "application/geo+json",
  "feature": {
     "type": "Feature",
     "geometry":{
        "type": "Point",
        "coordinates": [-114.06,51.05]
     }
}
```

Chapter 9. SensorThings Service Interface

An OGC SensorThings API service exposes a service document resources that describe its data model. The service document lists the entity sets that can be CRUD. SensorThings API clients can use the service document to navigate the available entities in a hypermedia-driven fashion.

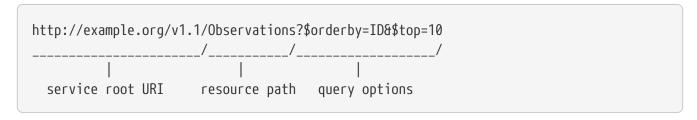
9.1. URI Components

The OGC SensorThings API service groups the same types of entities into *entity sets*. Each entity has a unique identifier and one-to-many properties. Also, in the case of an entity holding a relationship with entities in other entity sets, this type of relationship is expressed with navigation properties (*i.e.*, navigationLink and associationLink).

Therefore, in order to perform CRUD actions on the resources, the first step is to address to the target resource(s) through URI. There are three major URI components used here, namely (1) *the service root URI*, (2) the *resource path*, and (3) the *query options*. In addition, the service root URI consists of two parts: (1) the location of the SensorThings service and (2) the version number. The version number follows the format indicated below:

```
"v"majorversionnumber + "." + minorversionnumber
```

Example 9: complete URI example



By attaching the resource path after the service root URI, clients can address to different types of resources such as an entity set, *an entity*, *a property*, or *a navigation property*. Finally, clients can apply query options after the resource path to further process the addressed resources, such as sorting by properties or filtering with criteria.

9.2. Resource Path

Requirements Class	
http://www.opengis.net/	spec/iot_sensing/1.1/req/resource-path
Target Type	Web Service
Requirement	http://www.opengis.net/spec/iot_sensing/1.1/req/resource-path/resource-path-to-entities

Requirements Class	
Dependency	

The resource path comes right after the service root URI and can be used to address to different resources. The following lists the usages of the resource path.

Req 19: resource-path/resource-path-to-entities

An OGC SensorThings API service SHALL support all the resource path usages listed in Section 9.2.

http://www.opengis.net/spec/iot_sensing/1.1/req/resource-path/resource-path-to-entities

9.2.1. Usage 1: no resource path

URI Pattern: SERVICE_ROOT_URI

Response: A JSON object with a property named value and a property named serverSettings. The value of the property named value SHALL be a JSON Array containing one element for each entity set of the SensorThings Service. The value of the property named serverSettings SHALL be a JSON Object describing the features the server supports that can not easily be detected by querying the service.

Each element of the value array SHALL be a JSON object with at least two name/value pairs, one with name name containing the name of the entity set (e.g., Things, Locations, Datastreams, Observations, ObservedProperties and Sensors) and one with name url containing the URL of the entity set, which may be an absolute or a relative URL.

[Adapted from OData 4.0-JSON-Format section 5]

The serverSettings object SHALL contain the property conformance of the type Array, containing the URIs of all requirements from this specification and any extensions that the service implements. If a service implements all requirements from a requirements class, it only needs to list the requirements class id.

Security extensions can modify the list of requirements to only show those requirements that the user is allowed to use. For example, if a user is not allowed to delete entities, the security extension can hide the create-update-delete/delete-entity requirement. In the most extreme case, a security extension would hide all requirements for a user that is not authenticated, except its own requirement and the instructions on how to authenticate.

Extensions that need to expose additional server settings may do so in a property of the serverSettings object that is named after the conformance class URI of the requirement that defines this setting.

Example 10: a SensorThings request with no resource path

```
http://example.org/v1.1/
```

Example Response:

```
{
 "serverSettings": {
    "conformance": [
        "http://www.opengis.net/spec/iot sensing/1.1/reg/datamodel",
        "http://www.opengis.net/spec/iot_sensing/1.1/req/resource-path/resource-path-
to-entities",
        "http://www.opengis.net/spec/iot_sensing/1.1/req/request-data",
        "http://www.opengis.net/spec/iot_sensing/1.1/req/create-update-delete/create-
entity",
        "http://www.opengis.net/spec/iot_sensing/1.1/req/create-update-delete/link-to-
existing-entities",
        "http://www.opengis.net/spec/iot_sensing/1.1/req/create-update-delete/deep-
insert",
        "http://www.opengis.net/spec/iot_sensing/1.1/reg/create-update-delete/deep-
insert-status-code",
        "http://www.opengis.net/spec/iot_sensing/1.1/req/create-update-delete/update-
entity",
        "http://www.opengis.net/spec/iot_sensing/1.1/reg/create-update-delete/delete-
entity",
        "http://www.opengis.net/spec/iot_sensing/1.1/req/create-update-
delete/historical-location-auto-creation",
        "http://www.opengis.net/spec/iot_sensing/1.1/req/create-observations-via-
mgtt/observations-creation",
        "http://www.opengis.net/spec/iot_sensing/1.1/reg/receive-updates-via-
mqtt/receive-updates"
    "http://www.opengis.net/spec/iot_sensing/1.1/req/receive-updates-via-mqtt/receive-
updates": {
      "endpoints": [
        "mqtt://server.example.com:1833",
        "ws://server.example.com/sensorThings",
      1
    },
    "http://www.opengis.net/spec/iot_sensing/1.1/req/create-observations-via-
mqtt/observations-creation": {
      "endpoints": [
        "mqtts://server.example.com:8883",
        "wss://server.example.com:443/sensorThings"
   }
 },
  "value": [
      "name": "Things",
```

```
"url": "http://example.org/v1.1/Things"
   },
    {
      "name": "Locations",
      "url": "http://example.org/v1.1/Locations"
    },
    {
      "name": "Datastreams",
      "url": "http://example.org/v1.1/Datastreams"
    },
      "name": "Sensors",
      "url": "http://example.org/v1.1/Sensors"
    },
    {
      "name": "Observations",
      "url": "http://example.org/v1.1/Observations"
    },
      "name": "ObservedProperties",
      "url": "http://example.org/v1.1/ObservedProperties"
   },
    {
      "name": "FeaturesOfInterest",
      "url": "http://example.org/v1.1/FeaturesOfInterest"
 ]
}
```

9.2.2. Usage 2: address to a collection of entities

To address to an entity set, users can simply put the entity set name after the service root URI. The service returns a JSON object with a property of value. The value of the property SHALL be a list of the entities in the specified entity set.

URI Pattern: SERVICE_ROOT_URI/ENTITY_SET_NAME

Response: A list of all entities (with all the properties) in the specified entity set when there is no service-driven pagination imposed. The response is represented as a JSON object containing a name/value pair named value. The value of the value name/value pair is a JSON array where each element is representation of an entity or a representation of an entity reference. An empty collection is represented as an empty JSON array.

The count annotation represents the number of entities in the collection. If present, it comes before the value name/value pair.

When there is service-driven pagination imposed, the nextLink annotation is included in a response that represents a partial result.

```
[Adapted from OData 4.0-JSON-Format section 12]
```

Example 11 an example to address an entity set

Example Request:

```
http://example.org/v1.1/ObservedProperties
```

Example Response:

```
{
  "@iot.count":84,
  "value": [
      "@iot.id": 1,
      "@iot.selfLink": "http://example.org/v1.1/ObservedProperties(1)",
      "Datastreams@iot.navigationLink": "ObservedProperties(1)/Datastreams",
      "description": "The dew point is the temperature at which the water
                      vapor in air at constant barometric pressure condenses
                      into liquid water at the same rate at which it evaporates.",
      "name": "DewPoint Temperature",
     "definition": "http://dbpedia.org/page/Dew_point"
   },
    {
      "@iot.id ": 2,
      "@iot.selfLink": "http://example.org/v1.1/ObservedProperties(2)",
      "Datastreams@iot.navigationLink": "ObservedProperties(2)/Datastreams",
      "description": "Relative humidity is the ratio of the partial pressure
                      of water vapor in an air-water mixture to the saturated
                      vapor pressure of water at a prescribed temperature.",
      "name": "Relative Humidity",
      "definition": "http://dbpedia.org/page/Relative_humidity"
   },{...},{...},{...}
  "@iot.nextLink":"http://example.org/v1.1/ObservedProperties?$top=5&$skip=5"
}
```

9.2.3. Usage 3: address to an entity in a collection

Users can address to a specific entity in an entity set by place the unique identifier of the entity between brace symbol "()" and put after the entity set name. The service then returns the entity with all its properties.

URI Pattern: SERVICE ROOT URI/ENTITY SET NAME(ID OF THE ENTITY)

Response: A JSON object of the entity (with all its properties) that holds the specified id in the entity set.

Example 12: an example request that addresses to an entity in a collection

Example Request:

```
http://example.org/v1.1/Things(1)
```

9.2.4. Usage 4: address to a property of an entity

Users can address to a property of an entity by specifying the property name after the URI addressing to the entity. The service then returns the value of the specified property. If the property has a complex type value, properties of that value can be addressed by further property name composition.

If the property is single-valued and has the null value, the service SHALL respond with 204 No Content. If the property is not available, for example due to permissions, the service SHALL respond with 404 Not Found.

```
[Adapted from OData 4.0-Protocol 11.2.3]
```

URI Pattern: SERVICE_ROOT_URI/RESOURCE_PATH_TO_AN_ENTITY/PROPERTY_NAME

Response: The specified property of an entity that holds the id in the entity set.

Example 13: an example to address to a property of an entity

Example Request:

```
http://example.org/v1.1/Observations(1)/resultTime
```

Example Response:

```
{
    "resultTime": "2010-12-23T10:20:00-07:00"
}
```

9.2.5. Usage 5: address to the value of an entity's property

To address the raw value of a primitive property, clients append a path segment containing the string \$value to the property URL.

The default format for TM_Object types is text/plain using the ISO8601 format, such as 2014-03-01T13:00:00Z/2015-05-11T15:30:00Z for TM Period and 2014-03-01T13:00:00Z for TM Instant.

URI Pattern:

SERVICE ROOT URI/ENTITY SET NAME(ID OF THE ENTITY)/PROPERTY NAME/\$value

Response: The raw value of the specified property of an entity that holds the id in the entity set.

Example 14: an example of addressing to the value of an entity's property

Example:

http://example.org/v1.1/Observations(1)/resultTime/\$value

Example Response:

2015-01-12T23:00:13-07:00

9.2.6. Usage 6: address to a navigation property (navigationLink)

As the entities in different entity sets may hold some relationships, users can request the linked entities by addressing to a navigation property of an entity. The service then returns one or many entities that hold a certain relationship with the specified entity.

URI Pattern: SERVICE_ROOT_URI/ENTITY_SET_NAME(ID_OF_THE_ENTITY)/LINK_NAME

Response: A JSON object of one entity or a JSON array of many entities that holds a certain relationship with the specified entity.

Example 15: an example request addressing to a navigational property

http://example.org/v1.1/Datastreams(1)/Observations

returns all the Observations in the Datastream that holds the id 1.

9.2.7. Usage 7: address to an associationLink

As the entities in different entity sets may hold some relationships, users can request the linked entities' selfLinks by addressing to an association link of an entity. An associationLink can be used to retrieve a reference to an entity or an entity set related to the current entity. Only the selfLinks of related entities are returned when resolving associationLinks.

URI Pattern: SERVICE_ROOT_URI/ENTITY_SET_NAME(KEY_OF_THE_ENTITY)/LINK_NAME/\$ref

Response: A JSON object with a value property. The value of the value property is a JSON array containing one element for each associationLink. Each element is a JSON object with a name/value pairs. The name is @iot.selfLink and the value is the selfLink of the related entity.

Example 16: an example of addressing to an association link

Example Request:

http://example.org/v1.1/Datastreams(1)/Observations/\$ref

returns all the selfLinks of the Observations of Datastream(1).

Example Response:

```
{
    "value": [
        {
            "@iot.selfLink": "http://example.org/v1.1/Observations(1)"
        },
        {
            "@iot.selfLink": "http://example.org/v1.1/Observations(2)"
        }
    ]
}
```

9.2.8. Usage 8: nested resource path

As users can use navigation properties to link from one entity set to another, users can further extend the resource path with unique identifiers, properties, or links (*i.e.*, Usage 3, 4 and 6).

Example 17: examples of nested resource path

Example Request 1:

```
http://example.org/v1.1/Datastreams(1)/Observations(1)
```

returns a specific Observation entity in the Datastream.

Example Request 2:

```
http://example.org/v1.1/Datastreams(1)/Observations(1)/resultTime
```

turns the resultTime property of the specified Observation in the Datastream.

Example Request 3:

```
http://example.org/v1.1/Datastreams(1)/Observations(1)/FeatureOfInterest
```

returns the FeatureOfInterest entity of the specified Observation in the Datastream.

9.3. Requesting Data

Requirements Class

http://www.opengis.net/spec/iot_sensing/1.1/req/request-data

Requirements Class		
Target Type	Web Service	
Requirement	http://www.opengis.net/spec/iot_sensing/1.1/req/request-data/order	
Requirement	http://www.opengis.net/spec/iot_sensing/1.1/req/request-data/expand	
Requirement	http://www.opengis.net/spec/iot_sensing/1.1/req/request-data/select	
Requirement	http://www.opengis.net/spec/iot_sensing/1.1/req/request-data/status-code	
Requirement	http://www.opengis.net/spec/iot_sensing/1.1/req/request-data/query-status-code	
Requirement	http://www.opengis.net/spec/iot_sensing/1.1/req/request-data/orderby	
Requirement	http://www.opengis.net/spec/iot_sensing/1.1/req/request-data/top	
Requirement	http://www.opengis.net/spec/iot_sensing/1.1/req/request-data/skip	
Requirement	http://www.opengis.net/spec/iot_sensing/1.1/req/request-data/count	
Requirement	http://www.opengis.net/spec/iot_sensing/1.1/req/request-data/filter	
Dependency	http://docs.oasis-open.org/odata/odata/v4.0/errata02/os/complete/part1-protocol/odata-v4.0-errata02-os-part1-protocol-complete.html#_Toc406398292	
Dependency	http://docs.oasis-open.org/odata/odata/v4.0/errata02/os/complete/part1-protocol/odata-v4.0-errata02-os-part1-protocol-complete.html#_Toc406398297	
Dependency	http://docs.oasis-open.org/odata/odata/v4.0/errata02/os/complete/part1-protocol/odata-v4.0-errata02-os-part1-protocol-complete.html#_Toc406398299	
Dependency	http://docs.oasis-open.org/odata/odata/v4.0/errata02/os/complete/part1-protocol/odata-v4.0-errata02-os-part1-protocol-complete.html#_Toc406398300	

Clients issue HTTP GET requests to OGC SensorThings API services for data. The resource path of the URL specifies the target of the request. Additional query operators can be specified through query options that are presented as follows. The query operators are prefixed with a dollar (\$) character and specified as key-value pairs after the question symbol (?) in the request URI. Many of

the OGC SensorThings API's query options are adapted from OData's query options. OData developers should be able to pick up SensorThings API query options very quickly.

Req 20: request-data/status-code

OGC SensorThings API services are hypermedia driven services that return URLs to the client. If a client subsequently requests the advertised resource and the URL has expired, then the service SHALL respond with 410 Gone. If this is not feasible, the service SHALL respond with 404 Not Found.

http://www.opengis.net/spec/iot_sensing/1.1/req/request-data/status-code

Req 21: request-data/query-status-code

If a service does not support a system query option, it SHALL fail any request that contains the unsupported option and SHALL return 501 Not Implemented.

http://www.opengis.net/spec/iot_sensing/1.1/req/request-data/query-status-code

9.3.1. Evaluating System Query Options

Req 22: request-data/order

An OGC SensorThings API service SHALL evaluate the system query options following the order specified in Section 9.3.1.

http://www.opengis.net/spec/iot_sensing/1.1/req/request-data/order

The OGC SensorThings API adapts many of OData's system query options and their usage. These query options allow refining the request.

The result of the service request is as if the system query options were evaluated in the following order.

Prior to applying any server-driven pagination:

- \$filter
- \$count
- \$orderby
- \$skip
- \$top

After applying any server-driven pagination:

- \$expand
- \$select

9.3.2. Specifying Properties to Return

The \$select and \$expand system query options enable the client to specify the set of properties to be included in a response.

9.3.2.1. \$expand

Req 23: request-data/expand

The \$expand system query option indicates the related entities to be represented inline. The value of the \$expand query option SHALL be a comma separated list of navigation property names. Additionally, each navigation property can be followed by a forward slash and another navigation property to enable identifying a multi-level relationship.

http://www.opengis.net/spec/iot_sensing/1.1/req/request-data/expand

Example 18: examples of \$expand query option

Example Request 1:

http://example.org/v1.1/Things?\$expand=Datastreams

returns the entity set of Things as well as each of the Datastreams associated with each Thing entity.

Example Request 1 Response:

```
"values": [
    {
      "@iot.id": 1,
      "@iot.selfLink": "http://example.org/v1.1/Things(1)",
      "Locations@iot.navigationLink": "Things(1)/Locations",
      "Datastreams@iot.count":1,
      "Datastreams": [
          "@iot.id": 1,
          "@iot.selfLink": "http://example.org/v1.1/Datastreams(1)",
          "name": "oven temperature",
          "description": "This is a datastream measuring the air temperature in an
oven.",
          "unitOfMeasurement": {
            "name": "degree Celsius",
            "symbol": "°C",
            "definition": "http://unitsofmeasure.org/ucum.html#para-30"
          },
          "observationType": "http://www.opengis.net/def/observationType/OGC-
OM/2.0/OM_Measurement",
          "observedArea": {
            "type": "Polygon",
            "coordinates": [[[100,0],[101,0],[101,1],[100,1],[100,0]]]
          },
          "phenomenonTime": "2014-03-01T13:00:00Z/2015-05-11T15:30:00Z",
          "resultTime": "2014-03-01T13:00:00Z/2015-05-11T15:30:00Z"
        }
      1,
      "HistoricalLocations@iot.navigationLink": "Things(1)/HistoricalLocations",
      "description": "This thing is a convection oven.",
      "name": "Oven",
      "properties": {
        "owner": "John Doe",
        "color": "Silver"
      }
    }
  1
}
```

Example Request 2:

```
http://example.org/v1.1/Things?$expand=Datastreams/ObservedProperty
```

returns the collection of Things, the Datastreams associated with each Thing, and the ObservedProperty associated with each Datastream.

Example Request 3:

```
http://example.org/v1.1/Datastreams(1)?$expand=Observations,ObservedProperty
```

returns the Datastream whose id is 1 as well as the Observations and ObservedProperty associated with this Datastream.

Query options can be applied to the expanded navigation property by appending a semicolon-separated list of query options, enclosed in parentheses, to the navigation property name. Allowed system query options are \$filter, \$select, \$orderby, \$skip, \$top, \$count, and \$expand.

```
[Adapted from OData 4.0- URL 5.1.2]
```

Example Request 4:

```
http://example.org/v1.1/Datastreams(1)?$expand=Observations($filter=result eq 1)
```

returns the Datastream whose id is 1 as well as its Observations with a result equal to 1.

9.3.2.2. \$select

Reg 24: request-data/select

The \$select system query option requests the service to return only the properties explicitly requested by the client. The value of a \$select query option SHALL be a comma-separated list of selection clauses. Each selection clause SHALL be a property name (including navigation property names). In the response, the service SHALL return the specified content, if available, along with any available expanded navigation properties.

```
[Adapted from OData 4.0-Protocol 11.2.4.1]
```

http://www.opengis.net/spec/iot_sensing/1.1/req/request-data/select

Example 19: examples of \$select query option

Example Request 1:

```
http://example.org/v1.1/Observations?$select=result,resultTime
```

returns only the result and resultTime properties for each Observation entity.

Example Request 2:

http://example.org/v1.1/Datastreams(1)?\$select=id,Observations&\$expand=Observations/FeatureOfInterest

returns the id property of the Datastream entity, and all the properties of the entity identified by the Observations and FeatureOfInterest navigation properties.

Example Request 3:

```
http://example.org/v1.1/Datastreams(1)?$expand=Observations($select=result)
```

returns the Datastream whose id is 1 as well as the result property of the entity identified by the Observations navigation property.

9.3.3. Query Entity Sets

9.3.3.1. **\$orderby**

```
Req 25: request-data/orderby
```

The \$orderby system query option specifies the order in which items are returned from the service. The value of the \$orderby system query option SHALL contain a comma-separated list of expressions whose primitive result values are used to sort the items. A special case of such an expression is a property path terminating on a primitive property.

The expression MAY include the suffix asc for ascending or desc for descending, separated from the property name by one or more spaces. If asc or desc is not specified, the service SHALL order by the specified property in ascending order.

Null values SHALL come before non-null values when sorting in ascending order and after non-null values when sorting in descending order.

Items SHALL be sorted by the result values of the first expression, and then items with the same value for the first expression SHALL be sorted by the result value of the second expression, and so on.

```
[Note: Adapted from OData 4.0-Protocol 11.2.5.2]
```

http://www.opengis.net/spec/iot_sensing/1.1/req/request-data/orderby

Example 20: examples of \$orderby query option

Example Request 1:

http://example.org/v1.1/Observations?\$orderby=result

returns all Observations ordered by the result property in ascending order.

Example Request 2:

http://example.org/v1.1/Observations?\$expand=Datastream&\$orderby=Datastreams/id desc, phenomenonTime

returns all Observations ordered by the id property of the linked Datastream entry in descending order, then by the phenomenonTime property of Observations in ascending order.

9.3.3.2. \$top

Req 26: request-data/top

The \$top system query option specifies the limit on the number of items returned from a collection of entities. The value of the \$top system query option SHALL be a non-negative integer n. The service SHALL return the number of available items up to but not greater than the specified value n.

If no unique ordering is imposed through an \$orderby query option, the service SHALL impose a stable ordering across requests that include \$top.

[Note: Adapted from OData 4.0-Protocol 11.2.5.3]

In addition, if the \$top value exceeds the service-driven pagination limitation (*i.e.*, the largest number of entities the service can return in a single response), the \$top query option SHALL be discarded and the server-side pagination limitation SHALL be imposed.

http://www.opengis.net/spec/iot_sensing/1.1/req/request-data/top

Example 21: examples of \$top query option

Example Request 1:

http://example.org/v1.1/Things?\$top=5

returns only the first five entities in the Things collection.

Example Request 2:

http://example.org/v1.1/Observations?\$top=5&\$orderby=phenomenonTime%20desc

returns the first five Observation entries after sorted by the phenomenonTime property in descending order.

9.3.3.3. \$skip

Req 27: request-data/skip

The \$skip system query option specifies the number for the items of the queried collection that SHALL be excluded from the result. The value of \$skip system query option SHALL be a nonnegative integer n. The service SHALL return items starting at position n+1.

Where \$top and \$skip are used together, \$skip SHALL be applied before \$top, regardless of the order in which they appear in the request.

If no unique ordering is imposed through an \$orderby query option, the service SHALL impose a stable ordering across requests that include \$skip.

[Note: Adapted from OData 4.0-Protocol 11.2.5.4]

http://www.opengis.net/spec/iot_sensing/1.1/req/request-data/skip

Example 22: examples of \$skip query option

Example Request 1:

http://example.org/v1.1/Things?\$skip=5

returns Thing entities starting with the sixth Thing entity in the Things collection.

Example Request 2:

http://example.org/v1.1/Observations?\$skip=2&\$top=2&\$orderby=resultTime

returns the third and fourth Observation entities from the collection of all Observation entities when the collection is sorted by the resultTime property in ascending order.

9.3.3.4. \$count

Req 28: request-data/count

The \$count system query option with a value of true specifies that the total count of items within a collection matching the request SHALL be returned along with the result. A \$count query option with a value of false (or not specified) hints that the service SHALL not return a count.

The service SHALL return an HTTP Status code of 400 Bad Request if a value other than true or false is specified.

The \$count system query option SHALL ignore any \$top, \$skip, or \$expand query options, and SHALL return the total count of results across all pages including only those results matching any specified \$filter. Clients should be aware that the count returned inline may not exactly equal the actual number of items returned, due to latency between calculating the count and enumerating the last value or due to inexact calculations on the service.

```
[Adapted from OData 4.0-Protocol 11.2.5.5]
```

http://www.opengis.net/spec/iot_sensing/1.1/req/request-data/count

Example 23: examples of \$count query option

Example Request 1:

```
http://example.org/v1.1/Things?$count=true
```

returns, along with the results, the total number of Things in the collection.

Example Response:

```
{
    "@iot.count": 2,
    "value": [
        {…},
        {…}
]
```

9.3.3.5. \$filter

```
Req 29: request-data/filter
```

The \$filter system query option allows clients to filter a collection of entities that are addressed by a request URL. The expression specified with \$filter is evaluated for each entity in the collection, and only items where the expression evaluates to true SHALL be included in the response. Entities for which the expression evaluates to false or to null, or which reference properties that are unavailable due to permissions, SHALL be omitted from the response.

```
[Adapted from Data 4.0-URL Conventions 5.1.1]
```

The expression language that is used in \$filter operators SHALL support references to properties and literals. The literal values SHALL be strings enclosed in single quotes, numbers and boolean values (true or false) or datetime values represented as ISO 8601 time string.

http://www.opengis.net/spec/iot_sensing/1.1/req/request-data/filter

Example 24: examples of \$filter query option

Example Request 1:

```
http://example.org/v1.1/Observations?$filter=result lt 10.00
```

returns all Observations whose result is less than 10.00.

In addition, clients can choose to use the properties of linked entities in the \$filter predicate. The following are examples of the possible uses of the \$filter in the data model of the SensorThings service.

Example Request 2:

```
http://example.org/v1.1/Observations?$filter=Datastream/id eq [1]
```

returns all Observations whose Datastream's id is 1.

Example Request 3:

```
http://example.org/v1.1/Things?$filter=geo.distance(Locations/location, geographyDPOINT(-122, 43)D) gt 1
```

returns Things that the distance between their last known locations and POINT(-122 43) is greater than 1.

Example Request 4:

http://example.org/v1.1/Things?\$expand=Datastreams/Observations/FeatureOfInterest&fil ter=Datastreams/Observations/FeatureOfInterest/id eq @FOI_10 and Datastreams/Observations/resultTime ge 2010-06-01T00:00:00Z and Datastreams/Observations/resultTime le 2010-07-01T00:00:00Z

returns Things that have any observations of a feature of interest with a unique identifier equals to 'FOI_1' in June 2010.

9.3.3.5.1. Built-in filter operations

The OGC SensorThings API supports a set of built-in filter operations, as described in the following table. These built-in filter operator usages and definitions follow the [OData Specification Section 11.2.5.1.1] and [OData Version 4.0 ABNF]. The operator precedence is described in [OData Version 4.0 Part 2: URL Conventions Section 5.1.1.8].

Req 30: request-data/built-in-filter-operations

The built-in filter operators SHALL be as defined in Table 22.

http://www.opengis.net/spec/iot_sensing/1.1/req/request-data/built-in-filter-operations

Table 22. Built-in Filter Operators

Operator	Description	Example	
Comparison Operators			
eq	Equal	<pre>/ObservedProperties?\$filter=unitOfMeasurement/name eq 'degree Celsius'</pre>	
ne	Not equal	<pre>/ObservedProperties?\$filter=unitOfMeasurement/name ne 'degree Celsius'</pre>	
gt	Greater than	/Observations?\$filter=result gt 20.0	
ge	Greater than or equal	/Observations?\$filter=result ge 20.0	
lt	Less than	/Observations?\$filter=result lt 100	
le	Less than or equal	/Observations?\$filter=result le 100	
Logical Operators			
and	Logical and	/Observations?\$filter=result le 3.5 and FeatureOfInterest/id eq 1	
or	Logical or	/Observations?\$filter=result gt 20 or result le 3.5	
not	Logical negation	/Things?\$filter=not startswith(description,'test')	
Arithmetic Operators			
add	Addition	/Observations?\$filter=result add 5 gt 10	
sub	Subtraction	/Observations?\$filter=result sub 5 gt 10	
mul	Multiplication	/Observations?\$filter=result mul 2 gt 2000	

Operator	Description	Example	
div	Division	/Observations?\$filter=result div 2 gt 4	
mod	Modulo	/Observations?\$filter=result mod 2 eq 0	
Grouping Operators			
()	Precedence grouping	/Observations?\$filter=(result sub 5) gt 10	

9.3.3.5.2. Built-in query functions

The OGC SensorThings API supports a set of functions that can be used with the \$filter or \$orderby query operations. The following table lists the available functions and they follows the OData Canonical function definitions listed in Section 5.1.1.4 of the [OData Version 4.0 Part 2: URL Conventions] and the syntax rules for these functions are defined in [OData Version 4.0 ABNF].

In order to support spatial relationship functions, SensorThings API defines nine additional geospatial functions based on the spatial relationship between two geometry objects. The spatial relationship functions are defined in the OGC Simple Feature Access specification [OGC 06-104r4 part 1, clause 6.1.2.3]. The names of these nine functions start with a prefix st_ following the OGC Simple Feature Access specification [OGC 06-104r4]. In addition, the Well-Known Text (WKT) format is the default input geometry for these nine functions.

Req 31: request-data/built-in-query-functions	
The built-in query functions SHALL be as defined in Table 23.	
http://www.opengis.net/spec/iot_sensing/1.1/req/request-data/built-in-query-functions	

Table 23. Built-in Query Functions

Function	Example	
String Functions		
bool substringof(string p0, string p1)	<pre>substringof('Sensor Things',description)</pre>	
bool endswith(string p0, string p1)	<pre>endswith(description,'Things')</pre>	
bool startswith(string p0, string p1)	startswith(description, 'Sensor')	
int length(string p0)	length(description) eq 13	
int indexof(string p0, string p1)	<pre>indexof(description, 'Sensor') eq 1</pre>	
string substring(string p0, int p1) string substring(string p0, int p1, int p2)	<pre>substring(description,1) eq 'ensor Things' substring(description,2,4) eq 'nsor'</pre>	
string tolower(string p0)	tolower(description) eq 'sensor things'	
string toupper(string p0)	toupper(description) eq 'SENSOR THINGS'	
string trim(string p0)	trim(description) eq 'Sensor Things'	

Function	Example		
string concat(string p0, string p1)	<pre>concat(concat(unitOfMeasurement/symbol,', '), unitOfMeasurement/name) eq 'degree, Celsius'</pre>		
Date Functions			
int year	year(resultTime) eq 2015		
int month	month(resultTime) eq 12		
int day	day(resultTime) eq 8		
int hour	hour(resultTime) eq 1		
int minute	minute(resultTime) eq 0		
int second	second(resultTime) eq 0		
int fractionalseconds	second(resultTime) eq 0		
int date	<pre>date(resultTime) ne date(validTime)</pre>		
time	time(resultTime) le validTime		
int totaloffsetminutes	totaloffsetminutes(resultTime) eq 60		
now	resultTime ge now()		
mindatetime	resultTime eq mindatetime()		
maxdatetime	resultTime eq maxdatetime()		
Math Functions			
round	round(result) eq 32		
floor	floor(result) eq 32		
ceiling	ceiling(result) eq 33		
Geospatial Functions			
double geo.distance(Point p0, Point p1)	<pre>geo.distance(location, geography'POINT (30 10)')</pre>		
double geo.length(LineString p0)	geo.length(geography'LINESTRING (30 10, 10 30, 40 40)')		
bool geo.intersects(Point p0, Polygon p1)	geo.intersects(location, geography'POLYGON ((30 10, 10 20, 20 40, 40 40, 30 10))')		
Spatial Relationship Functions			
bool st_equals	st_equals(location, geography'POINT (30 10)')		
bool st_disjoint	st_disjoint(location, geography'POLYGON ((30 10, 10 20, 20 40, 40 40, 30 10))')		
bool st_touches	<pre>st_touches(location, geography'LINESTRING (30 10, 10 30, 40 40)')</pre>		
bool st_within	st_within(location, geography'POLYGON ((30 10, 10 20, 20 40, 40 40, 30 10))')		
bool st_overlaps	st_overlaps(location, geography'POLYGON ((30 10, 10 20, 20 40, 40 40, 30 10))')		
bool st_crosses	<pre>st_crosses(location, geography'LINESTRING (30 10, 10 30, 40 40)')</pre>		

Function	Example
bool st_intersects	<pre>st_intersects(location, geography'LINESTRING (30 10, 10 30, 40 40)')</pre>
bool st_contains	<pre>st_contains(location, geography'POINT (30 10)')</pre>
bool st_relate	st_relate(location, geography'POLYGON ((30 10, 10 20, 20 40, 40 40, 30 10))', 'T******')

9.3.3.6. Server-Driven Paging (nextLink)

Req 32: request-data/pagination

Responses that include only a partial set of the items identified by the request URL SHALL contain a link that allows retrieving the next partial set of items. This link is called a nextLink; its representation is format-specific. The final partial set of items SHALL NOT contain a nextLink.

The nextLink annotation indicates that a response is only a subset of the requested collection of entities or collection of entity references. It contains a URL that allows retrieving the next subset of the requested collection.

SensorThings clients SHALL treat the URL of the nextLink as opaque, and SHALL NOT append system query options to the URL of a next link. Services may not allow a change of format on requests for subsequent pages using the next link.

```
[Adapted from OData 4.0-Protocol 11.2.5.7]
```

http://www.opengis.net/spec/iot_sensing/1.1/req/request-data/pagination

Example 25:

```
http://example.org/v1.1/Things
```

returns a subset of the Thing entities of requested collection of Things. The nextLink contains a link allowing retrieving the next partial set of items.

Example Response:

```
{
  "value": [
    {···},
    {···}
    ],
    "@iot.nextLink": "http://examples.org/v1.1/Things?$top=100&$skip=100"
}
```

Chapter 10. SensorThings Sensing Create-Update-Delete

Requirements Class		
http://www.opengis.net/spec/iot_sensing/1.1/req/create-update-delete		
Target Type	Web Service	
Requirement	http://www.opengis.net/spec/iot_sensing/1.1/req/create-update-delete/create-entity	
Requirement	http://www.opengis.net/spec/iot_sensing/1.1/req/create-update-delete/link-to-existing-entities	
Requirement	http://www.opengis.net/spec/iot_sensing/1.1/req/create-update-delete/deep-insert	
Requirement	http://www.opengis.net/spec/iot_sensing/1.1/req/create-update-delete/deep-insert-status-code	
Requirement	http://www.opengis.net/spec/iot_sensing/1.1/req/create-update-delete/update-entity	
Requirement	http://www.opengis.net/spec/iot_sensing/1.1/req/create-update-delete/update-entity-put	
Requirement	http://www.opengis.net/spec/iot_sensing/1.1/req/create-update-delete/update-entity-jsonpatch	
Requirement	http://www.opengis.net/spec/iot_sensing/1.1/req/create-update-delete/delete-entity	
Requirement	http://www.opengis.net/spec/iot_sensing/1.1/req/create-update-delete/historical-location-auto-creation	
Dependency	http://docs.oasis-open.org/odata/odata/v4.0/errata02/os/complete/part1-protocol/odata-v4.0-errata02-os-part1-protocol-complete.html#_Toc406398328	
Dependency	http://docs.oasis-open.org/odata/odata/v4.0/errata02/os/complete/part1-protocol/odata-v4.0-errata02-os-part1-protocol-complete.html#_Toc406398329	

10.1. Overview

As many IoT devices are resource-constrained, the SensorThings API adopts the efficient REST web service style. That means the Create, Update, Delete actions can be performed on the SensorThings entity types. The following subsection explains the Create, Update, and Delete protocol.

10.2. Create an entity

Req 33: create-update-delete/create-entity

To create an entity in a collection, the client SHALL send a HTTP POST request to that collection's URL. The POST body SHALL contain a single valid entity representation.

If the target URL for the collection is a navigationLink, the new entity is automatically linked to the entity containing the navigationLink.

Upon successful completion, the response SHALL contain a HTTP location header that contains the selfLink of the created entity.

Upon successful completion the service SHALL respond with either 201 Created, or 204 No Content.

[Adapted from Data 4.0-Protocol, 11.4.2 Create an Entity]

In addition, the link between entities SHALL be established upon creating an entity. Two use cases SHALL be considered: (1) link to existing entities when creating an entity, and (2) create related entities when creating an entity. The requests for these two use cases are described in the following subsection.

When clients create resources in a SensorThings service, they SHALL follow the integrity constraints listed in Table 24. For example, a Datastream entity SHALL link to a Thing entity. When a client wants to create a Datastream entity, the client needs to either (1) create a linked Thing entity in the same request or (2) link to an already created Thing entity. The complete integrity constraints for creating resources are shown in the following table.

Special case #1 - When creating an Observation entity that links to a FeatureOfInterest entity: Sometimes the FeatureOfInterest of an Observation is the Location of the Thing. For example, a wifi-connected thermostat's temperature observation's feature-of-interest can be the location of the smart thermostat, that is the room where the smart thermostat is located in.

In this case, when a client creates an Observation entity, the client SHOULD omit the link to a FeatureOfInterest entity in the POST body message and SHOULD not create a related FeatureOfInterest entity with deep insert. And if the service detects that there is no link to a FeatureOfInterest entity in the POST body message that creates an Observation entity, the service SHALL either (1) create a FeatureOfInterest entity by using the location property from the Location of the Thing entity when there is no FeatureOfInterest whose location property is from the Location of the Thing entity or (2) link to the FeatureOfInterest whose location property is from the Location of the Thing entity.

Special case #2: In the context of IoT, many Observations' resultTime and phenomenonTime cannot be distinguished or the resultTime is not available. In this case, when a client creates an Observation entity, the client MAY omit the resultTime and the service SHOULD assign a null value to the resultTime.

http://www.opengis.net/spec/iot_sensing/1.1/req/create-update-delete/create-entity

Table 24. Integrity constraints when creating an entity

Scenario	Integrity Constraints
Create a Thing entity	-
Create a Location entity	-
Create a Datastream entity	SHALL link to a Thing entity.
	SHALL link to a Sensor entity
	SHALL link to an ObservedProperty entity.
Create a Sensor entity	-
Create an ObservedProperty entity	-
Create an Observation entity	SHALL link to a Datastream entity.
	SHALL link to a FeatureOfInterest entity. If no link specified, the service SHALL create a FeatureOfInterest entity from the content of the Location entities.
Create a FeatureOfInterest entity	-

10.2.1. Request

HTTP Method

POST

URI Pattern

 ${\tt SERVICE_ROOT_URI/COLLECTION_NAME}$

Header

Content-Type: application/json

Message Body

A single valid entity representation for the specified collection.

Example 26: create a Thing entity

```
POST /v1.1/Things HTTP/1.1

Host: example.org/
Content-Type: application/json

{
    "name": "thermostat",
    "description":"This is a smart thermostat with WiFi communication capabilities."
}
```

10.2.1.1. Link to existing entities when creating an entity

Req 34: create-update-delete/link-to-existing-entities

A SensorThings API service, that supports entity creation, SHALL support linking new entities to existing entities upon creation. To create a new entity with links to existing entities in a single request, the client SHALL include the unique identifiers of the related entities associated with the corresponding navigation properties in the request body.

In the case of creating an Observation whose FeatureOfInterest is the Thing's Location (that means the Thing entity has a related Location entity), the request of creating the Observation SHOULD NOT include a link to a FeatureOfInterest entity. The service will first automatically create a FeatureOfInterest entity from the Location of the Thing and then link to the Observation.

In the complex use case of a Thing has multiple Location representations, the service SHOULD decide the default Location encoding when an Observation's FeatureOfInterest is the Thing's Location.

http://www.opengis.net/spec/iot_sensing/1.1/req/create-update-delete/link-to-existing-entities

Example 27: create an Observation entity, which links to an existing Sensor entity (whose id is 1), an existing FeatureOfInterest entity (whose id is 2).

```
POST /v1.1/Observations HTTP/1.1
Host: example.org
Content-Type: application/json

{
    "Datastream": {
        "@iot.id": 1
    },
    "phenomenonTime": "2013-04-18T16:15:00-07:00",
    "result": 124,
    "FeatureOfInterest": {
        "@iot.id": 2
    }
}
```

10.2.1.2. Create related entities when creating an entity

```
Req 35: create-update-delete/deep-insert
```

A request to create an entity that includes related entities, represented using the appropriate inline representation, is referred to as a "deep insert". A SensorThings service that supports entity creation SHALL support deep insert.

If the inline representation contains a value for a computed property (*i.e.*, id), the service SHALL ignore that value when creating the related entity.

On success, the service SHALL create all entities and relate them. On failure, the service SHALL NOT create any of the entities.

```
[Adapted from Data 4.0-Protocol 11.4.2.2]
```

http://www.opengis.net/spec/iot_sensing/1.1/reg/create-update-delete/deep-insert

Example 28: create a Thing while creating two related Sensors and one related Observation (which links to an existing FeatureOfInterest entity and an existing ObservedProperty entity).

```
POST /v1.1/Things HTTP1.1
Host: example.org
Content-Type: application/json

{
    "description": "This an oven with a temperature datastream.",
    "name": "oven",
    "Locations": [
        {
            "name": "CCIT",
```

```
"description": "Calgary Centre for Innovative Technologies",
      "encodingType": "application/geo+json",
      "location": {
        "type": "Feature",
        "geometry": {
          "type": "Point",
          "coordinates": [10,10]
        }
      }
    }
  ],
  "Datastreams": [
      "name": "oven temperature",
      "description": "This is a datastream for an ovenOs internal temperature.",
      "unitOfMeasurement": {
        "name": "degree Celsius",
        "symbol": "°C",
        "definition": "http://unitsofmeasure.org/ucum.html#para-30"
      },
      "observationType": "http://www.opengis.net/def/observationType/OGC-
OM/2.0/OM_Measurement",
      "observedArea": {
        "type": "Polygon",
        "coordinates": [[[100,0], [101,0], [101,1], [100,1], [100,0]]]
      },
      "phenomenonTime": "2009-01-11T16:22:25.00Z/2011-08-21T08:32:10.00Z",
      "Observations": [
        {
          "phenomenonTime": "2012-06-26T03:42:02-0600",
          "result": 70.4,
          "FeatureOfInterest": {
            "name": "CCIT #361",
            "description": "This is CCIT #361, NoahOs dadOs office",
            "encodingType": "application/geo+json",
            "feature": {
              "type": "Feature",
              "geometry": {
                "type": "Polygon",
                "coordinates": [
                  [[100,50], [10,9], [23,4], [100,50]], [[30,20], [10,4], [4,22],
[30,20]]
                ]
              }
          }
        }
      "ObservedProperty": {
        "name": "DewPoint Temperature",
        "definition":
```

10.2.2. Response

Req 36: create-update-delete/deep-insert-status-code

Upon successfully creating an entity, the service response SHALL contain a Location header that contains the URL of the created entity. Upon successful completion the service SHALL respond with 201 Created. Regarding all the HTTP status code, please refer to the HTTP Status Code section.

 $http://www.opengis.net/spec/iot_sensing/1.1/req/create-update-delete/deep-insert-status-code/insert-status$

10.3. Update an entity

Reg 37: create-update-delete/update-entity

To update an entity in a collection a SensorThings service SHALL follow the requirements as defined in Section 10.3.

http://www.opengis.net/spec/iot_sensing/1.1/req/create-update-delete/update-entity

Req 47: create-update-delete/update-entity-put

A SensorThings service that supports updates with PUT SHALL follow the requirements as defined in Section 10.3.

http://www.opengis.net/spec/iot_sensing/1.0/req/create-update-delete/update-entity-put

Req 48: create-update-delete/update-entity-jsonpatch

A SensorThings service that supports updates with the JSON PATCH format SHALL follow the requirements as defined in Section 10.3.

http://www.opengis.net/spec/iot_sensing/1.0/req/create-update-delete/update-entity-jsonpatch

10.3.1. Request

In SensorThings PATCH is the preferred means of updating an entity. PATCH provides more resiliency between clients and services by directly modifying only those values specified by the client.

The semantics of PATCH, as defined in [RFC5789], are to merge the content in the request payload with the entity's current state, applying the update only to those components specified in the request body. The properties provided in the payload corresponding to updatable properties SHALL replace the value of the corresponding property in the entity. Missing properties of the containing entity or complex property SHALL NOT be directly altered.

Services MAY additionally support PUT, but should be aware of the potential for data-loss in round-tripping properties that the client may not know about in advance, such as open or added properties, or properties not specified in metadata. Services that do not support PUT SHALL respond with an HTTP code 501 Not Implemented.

Services that support PUT SHALL replace all values of structural properties with those specified in the request body. Omitting a non-nullable property with no service-generated or default value from a PUT request results in a 400 Bad Request error.

Key and other non-updatable properties that are not tied to key properties of the principal entity, can be omitted from the request. If the request contains a value for one of these properties, the service SHALL ignore that value when applying the update.

The service ignores the entity id in the payload when applying the update.

The entity SHALL NOT contain related entities as inline content. It MAY contain binding information for navigation properties. For single-valued navigation properties this replaces the relationship. For collection-valued navigation properties this adds to the relationship.

On success, the response SHALL be a valid success response.

Services MAY additionally support JSON PATCH format [RFC6902] to express a sequence of operations to apply to a SensorThings entity.

[Adapted from OData 4.0-Protocol 11.4.3]

HTTP Method

PATCH or PUT

URI Pattern

An URI addressing to a single entity.

Header

Content-Type: application/json

Message Body

A single entity representation including a subset of properties for the specified collection.

Example 29: update the Thing whose id is 1.

```
PATCH /v1.1/Things(1) HTTP1.1
Host: example.org
Content-Type: application/json

{
    "description":"This thing is an oven."
}
```

10.3.2. Response

On success, the response SHALL be a valid success response. In addition, when the client sends an update request to a valid URL where an entity does not exist, the service SHALL fail the request.

Upon successful completion, the service must respond with 200 OK or 204 No Content. Regarding all the HTTP status code, please refer to the HTTP Status Code section.

10.4. Delete an entity

```
Req 38: create-update-delete/delete-entity
```

To delete an entity in a collection a SensorThings service SHALL follow the requirements as defined in Section 10.4.

http://www.opengis.net/spec/iot_sensing/1.1/req/create-update-delete/delete-entity

10.4.1. Request

A successful DELETE request to an entity's edit URL deletes the entity. The request body SHOULD be empty.

Services SHALL implicitly remove relations to and from an entity when deleting it; clients need not delete the relations explicitly.

Services MAY implicitly delete or modify related entities if required by integrity constraints. Table 25 lists SensorThings API's integrity constraints when deleting an entity.

HTTP Method

DELETE

URI Pattern

An URI addressing to a single entity.

Example 30: delete the Thing with unique identifier equals to 1

DELETE http://example.org/v1.1/Things(1)

Table 25. Integrity constraints when deleting an entity

Scenario	Integrity Constraints
Delete a Thing entity	Delete all the Datastream and HistoricalLocation entities linked to the Thing entity.
Delete a Location entity	Delete all the HistoricalLocation entities linked to the Location entity
Delete a Datastream entity	Delete all the Observation entities linked to the Datastream entity.
Delete a Sensor entity	Delete all the Datastream entities linked to the Sensor entity.
Delete an ObservedProperty entity	Delete all the Datastream entities linked to the ObservedProperty entity.
Delete an Observation entity	-
Delete a FeatureOfInterest entity	Delete all the Observation entities linked to the FeatureOfInterest entity.
Delete a HistoricalLocation entity entity	-

Chapter 11. Batch Requests

Requirements Class		
http://www.opengis.net/spec/iot_sensing/1.1/req/batch-request		
Target Type Web Service		
Requirement	http://www.opengis.net/spec/iot_sensing/1.1/req/batch-request/batch-request	
Dependency	http://docs.oasis-open.org/odata/odata/v4.0/errata02/os/complete/part1-protocol/odata-v4.0-errata02-os-part1-protocol-complete.html#_Toc406398359	

Req 39: batch-request/batch-request
The batch-processing of the SensorThings service SHALL be as defined in Chapter 11.
http://www.opengis.net/spec/iot_sensing/1.1/req/batch-request/batch-request

11.1. Introduction

The SensorThings service interface provides interfaces for users to perform CRUD actions on resources through different HTTP methods. However, as many IoT devices are resource-constrained, handling a large number of communications may not be practical. This section describes how a SensorThings service can support executing multiple operations sent in a single HTTP request through the use of batch processing. This section covers both how batch operations are represented and processed. SensorThings batch request extension is adapted from [OData 4.0 Protocol 11.7] and all subsections. The only difference is that the OData-Version header SHOULD be omitted in SensorThings. Readers are encouraged to read the OData specification section 11.7 before reading the examples below.

11.2. Batch-processing request

A batch request is represented as a Multipart MIME v1.0 message [RFC2046], a standard format allowing the representation of multiple parts, each of which may have a different content type, within a single request.

The example below shows a GUID as a boundary and example.org/v1.1/ for the URI of the service.

Batch requests are submitted as a single HTTP POST request to the batch endpoint of a service, located at the URL \$batch relative to the service root (e.g., example.org/v1.1/\$batch).

Note: In the example, request bodies are excluded in favor of English descriptions inside <>

brackets to simplify the example.

Example 31-1: A Batch Request header example

```
POST /v1.1/$batch HTTP/1.1
Host: example.org
Content-Type: multipart/mixed;boundary=batch_36522ad7-fc75-4b56-8c71-56071383e77b
<BATCH_REQUEST_BODY>
```

Note: The batch request boundary must be quoted if it contains any of the following special characters:

```
( ) < > @
, ; : / " [ ] ? =
```

11.2.1. Batch request body example

The following example shows a Batch Request that contains the following operations in the order listed

- A query request
- Change Set that contains the following requests:
- Insert entity (with Content-ID = 1)
- Update request (with Content-ID = 2)
- A second query request

Note: For brevity, in the example, request bodies are excluded in favor of English descriptions inside <> brackets.

Note also that the two empty lines after the Host header of the GET request are necessary: the first is part of the GET request header; the second is the empty body of the GET request, followed by a CRLF according to [RFC2046].

```
[Adapted from OData 4.0 Protocol 11.7.2]
```

Example 31-2: a Batch Request body example

```
POST /v1.1/$batch HTTP/1.1
Host: host
Content-Type: multipart/mixed;boundary=batch_36522ad7-fc75-4b56-8c71-56071383e77b
Content-Length: ###

--batch_36522ad7-fc75-4b56-8c71-56071383e77b
Content-Type: application/http
```

```
GET /v1.1/Things(1)
Host: host
--batch_36522ad7-fc75-4b56-8c71-56071383e77b
Content-Type: multipart/mixed;boundary=changeset_77162fcd-b8da-41ac-a9f8-9357efbbd
--changeset_77162fcd-b8da-41ac-a9f8-9357efbbd
Content-Type: application/http
Content-ID: 1
POST /v1.1/Things HTTP/1.1
Host: host
Content-Type: application/json
Content-Length: ###
<JSON representation of a new Thing>
--changeset_77162fcd-b8da-41ac-a9f8-9357efbbd
Content-Type: application/http
Content-ID: 2
PATCH /v1.1/Things(1) HTTP/1.1
Host: host
Content-Type: application/json
Content-Length: ###
<JSON representation of Things(1)>
--changeset_77162fcd-b8da-41ac-a9f8-9357efbbd--
--batch_36522ad7-fc75-4b56-8c71-56071383e77b
Content-Type: application/http
GET /v1.1/Things(3) HTTP/1.1
Host: host
--batch_36522ad7-fc75-4b56-8c71-56071383e77b--
```

11.2.2. Referencing new entities in a change set example

Create and update actions inside a change set can reference entities previously created inside the same change set. To make a created entity referenceable, the POST that creates the entity must have

a Content-ID header, the content of which can be any string. Subsequent requests in the same change set can now use the value of this header, prefixed with a \$, in places where the ID of the created entity is required. To ensure valid JSON, the resulting value will have to be encoded as a string.

Example 31-3: A Batch Request that contains the following operations in the order listed:

A batch request, containing a single change set that contains the following requests:

- 1. Insert a new Sensor entity (with Content-ID = sensor1)
- 2. Insert a new Datastream entity, referencing the previously created Sensor entity as "\$sensor1".

```
POST /v1.1/$batch HTTP/1.1
Host: host
Content-Type: multipart/mixed;boundary=batch_36522ad7-fc75-4b56-8c71-56071383e77b
--batch_36522ad7-fc75-4b56-8c71-56071383e77b
Content-Type: multipart/mixed; boundary=changeset 77162fcd-b8da-41ac-a9f8-9357efbbd
--changeset_77162fcd-b8da-41ac-a9f8-9357efbbd
Content-Type: application/http
Content-ID: sensor1
POST /v1.1/Sensors HTTP/1.1
Host: host
Content-Type: application/json
Content-Length: ###
  "name": "DS18B20",
  "description": "DS18B20 is an air temperature sensor",
  "encodingType": "application/pdf",
  "metadata": "http://datasheets.maxim-ic.com/en/ds/DS18B20.pdf"
--changeset_77162fcd-b8da-41ac-a9f8-9357efbbd
Content-Type: application/http
POST /v1.1/Things(5)/Datastreams HTTP/1.1
Host: host
Content-Type: application/json
Content-Length: ###
  "name": "Temperature Thing 5",
  "description": "The temperature of thing 5",
  "ObservedProperty: {"@iot.id": 12},
  "Sensor": {"@iot.id": "$sensor1"}
}
--changeset_77162fcd-b8da-41ac-a9f8-9357efbbd--
--batch 36522ad7-fc75-4b56-8c71-56071383e77b--
```

11.3. Batch-processing response

Example 31-4: referencing the batch request Example 31-2 above, assume all the requests except the final query request succeed. In this case the response would be:

```
HTTP/1.1
200 Ok
Content-Length: ####
Content-Type: multipart/mixed;boundary=b_243234_25424_ef_892u748
--b 243234 25424 ef 892u748
Content-Type: application/http
HTTP/1.1 200 Ok
Content-Type: application/json
Content-Length: ###
<JSON representation of the Thing entity with id = 1>
--b 243234 25424 ef 892u748
Content-Type: multipart/mixed; boundary=cs_12u7hdkin252452345eknd_383673037
--cs 12u7hdkin252452345eknd 383673037
Content-Type: application/http
Content-ID: 1
HTTP/1.1 201 Created
Content-Type: application/json
Location: http://host/v1.1/Things(99)
Content-Length: ###
<JSON representation of a new Thing entity>
--cs_12u7hdkin252452345eknd_383673037
Content-Type: application/http
Content-ID: 2
HTTP/1.1 204 No Content
Host: host
--cs_12u7hdkin252452345eknd_383673037--
--b 243234 25424 ef 892u748
Content-Type: application/http
HTTP/1.1 404 Not Found
Content-Type: application/json
Content-Length: ###
<Error message>
--b_243234_25424_ef_892u748--
```

11.4. Asynchronous batch requests

Example 31-5: referencing the Example 31-2 above again, assume that when interrogating the

monitor URL for the first time only the first request in the batch finished processing and all the remaining requests except the final query request succeed. In this case the response would be:

```
HTTP/1.1 200 Ok
Content-Length: ####
Content-Type: multipart/mixed; boundary=b_243234_25424_ef_892u748

--b_243234_25424_ef_892u748
Content-Type: application/http

HTTP/1.1 200 Ok
Content-Type: application/json
Content-Length: ###

<JSON representation of the Thing entity with id = 1>
--b_243234_25424_ef_892u748
Content-Type: application/http

HTTP/1.1 202 Accepted
Location: http://service-root/async-monitor
Retry-After: ###

--b_243234_25424_ef_892u748--
```

Client makes a second request using the returned monitor URL:

HTTP/1.1 200 Ok

Content-Length: ####

Content-Type: multipart/mixed;boundary=b_243234_25424_ef_892u748

--b_243234_25424_ef_892u748

Content-Type: multipart/mixed;boundary=cs_12u7hdkin252452345eknd_383673037

--cs_12u7hdkin252452345eknd_383673037

Content-Type: application/http

Content-ID: 1

HTTP/1.1 201 Created

Content-Type: application/json

Location: http://host/v1.1/Things(99)

Content-Length: ###

<JSON representation of a new Thing entity>

--cs_12u7hdkin252452345eknd_383673037

Content-Type: application/http

Content-ID: 2

HTTP/1.1 204 No Content

Host: host

--cs_12u7hdkin252452345eknd_383673037--

--b_243234_25424_ef_892u748

Content-Type: application/http

HTTP/1.1 404 Not Found

Content-Type: application/json

Content-Length: ###

<Error message>

--b_243234_25424_ef_892u748-

Chapter 12. SensorThings MultiDatastream extension

Requirements Class		
http://www.opengis.net/spec/iot_sensing/1.1/req/multi-datastream		
Target Type	Web Service	
Requirement	http://www.opengis.net/spec/iot_sensing/1.1/req/multi-datastream/properties	
Requirement	http://www.opengis.net/spec/iot_sensing/1.1/req/multi-datastream/relations	
Requirement	http://www.opengis.net/spec/iot_sensing/1.1/req/multi-datastream/constraints	

Observation results may have many data types, including primitive types like category or measure, but also more complex types such as time, location and geometry [OGC 10-004r3 and ISO 19156:2011]. SensorThings' MultiDatastream entity is an extension to handle complex observations when the result is an array.

A MultiDatastream groups a collection of Observations and the Observations in a MultiDatastream have a complex result type.

The MultiDatastream extension entities are depicted in Figure 3.

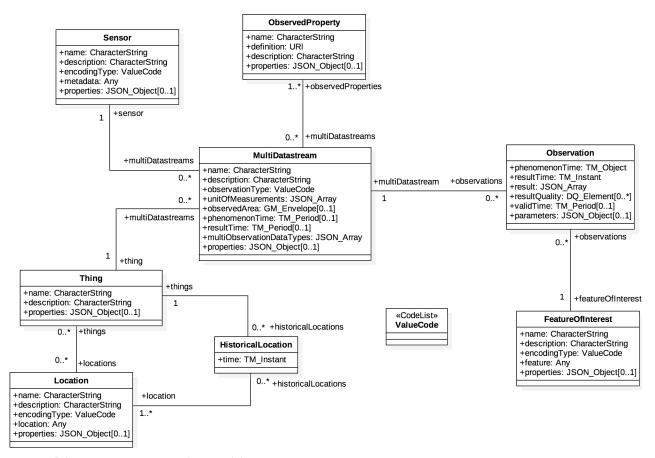


Figure 3. MultiDatastream Extension Entities

Req 40: multi-datastream/properties

Each MultiDatastream entity SHALL have the mandatory properties and MAY have the optional properties listed in Table 26.

http://www.opengis.net/spec/iot_sensing/1.1/req/multi-datastream/properties

Req 41: multi-datastream/relations

Each MultiDatastream entity SHALL have the direct relation between a MultiDatastream entity and other entity types listed in Table 27.

http://www.opengis.net/spec/iot_sensing/1.1/req/multi-datastream/relations

Table 26. Properties of a MultiDatastream entity

Name	Definition	Data type	Multiplicity and use
name	A property provides a label for Datastream entity, commonly a descriptive name.	CharacterString	One (mandatory)

Name	Definition	Data type	Multiplicity and use
description	The description of the Datastream entity.	CharacterString	One (mandatory)
unitOfMeasureme nts	A JSON array of JSON objects that containing three key-value pairs. The name property presents the full name of the unitOfMeasurement; the symbol property shows the textual form of the unit symbol; and the definition contains the URI defining the unitOfMeasurement. (see Req 42 for the constraints between unitOfMeasurement, multiObservationDataType and result)		One (mandatory) Note: It is possible an observation does not have a unit of measuremen t. For example, a count observation does not have a unit of measuremen t.
observationType	The type of Observation (with unique result type), which is used by the service to encode observations.		
multiObservation DataTypes	This property defines the observationType of each element of the result of a complex Observation.		One (mandatory)
properties	A JSON Object containing user-annotated properties as key-value pairs.		Zero-to-one
observedArea	The spatial bounding box of the spatial GM_Envelope extent of all FeatureOfInterests that belong to the Observations associated with this MultiDatastream.		Zero-to-one
phenomenonTime	The temporal interval of the phenomenon times of all observations belonging to this MultiDatastream. TM_Period 8601 Interval)		Zero-to-one

Name	Definition	Data type	Multiplicity and use
resultTime	The temporal interval of the result times of all observations belonging to this MultiDatastream.	TM_Period (ISO 8601 Time Interval)	Zero-to-one

Table 27. Direct relation between a MultiDatastream entity and other entity types

Entity type	Relation	Description
Thing	Many optional to one mandatory	A Thing has zero-to-many MultiDatastream. A MultiDatastream entity SHALL only link to a Thing as a collection of Observations.
Sensor	Many optional to one mandatory	The Observations in a MultiDatastream are performed by one-and-only-one Sensor. One Sensor MAY produce zero-to-many Observations in different MultiDatastreams.
ObservedProperty		The Observations of a MultiDatastream SHALL observe the same ObservedProperties entity set.
Observation	One mandatory to many optional	A MultiDatastream has zero-to-many Observations. One Observation SHALL occur in one-and-only-one MultiDatastream.

Table 28. Direct relation between an MultiDatastream's Observation entity and other entity types

Entity type	Relation	Description
MultiDatastream	Many optional to one mandatory	A MultiDatastream can have zero-to-many Observations. One Observation SHALL occur in one-and-only-one MultiDatastream.
FeatureOfInterest	Many optional to one mandatory	An Observation observes on one-and-only-one FeatureOfInterst. One FeatureOfInterest could be observed by one-to-many Observations.

Req 42: multi-datastream/constraints

The size and the order of each element of a MultiDatastream's unitOfMeasurements array (*i.e.*, MultiDatastream(id)/unitOfMeasurements) SHALL match the size and the order of each element of the related ObservedProperties collection (*i.e.*, MultiDatastreams(id)/ObservedProperties).

The size and the order of each element of a MultiDatastream's unitOfMeasurements array (*i.e.*, MultiDatastreams(id)/unitOfMeasurements) SHALL match the size and the order of each element of all related Observations' result (*i.e.*, MultiDatastreams(id)/Observations?\$select=result).

The size and the order of each element of a MultiDatastream's unitOfMeasurements array (*i.e.*, MultiDatastreams(id)/unitOfMeasurements) SHALL match the size and the order of each element of the MultiDatastream's multiObservationDataTypes array (*i.e.*, MultiDatastreams(id)/multiObservationDataTypes).

When a complex result's element does not have a unit of measurement (e.g., a OM_TruthObservation type), the corresponding unitOfMeasurement element SHALL have null values.

http://www.opengis.net/spec/iot_sensing/1.1/req/multi-datastream/constraints

Example 32: MultiDatastream entity example 1

```
"@iot.id": 1,
  "@iot.selfLink": "http://example.org/v1.1/MultiDatastreams(1)",
 "Thing@iot.navigationLink": "MultiDatastreams(1)/Thing",
 "Sensor@iot.navigationLink": "MultiDatastreams(1)/Sensor",
  "ObservedProperty@iot.navigationLink": "MultiDatastreams(1)/ObservedProperties",
  "Observations@iot.navigationLink": "MultiDatastreams/Observations",
 "name": "temperature, RH, visibility",
  "description": "This is a MultiDatastream from a simple weather station measuring
air temperature, relative humidity and visibility",
  "observationType": "http://www.opengis.net/def/observationType/OGC-
OM/2.0/OM_ComplexObservation",
  "multiObservationDataTypes": [
    "http://www.opengis.net/def/observationType/OGC-OM/2.0/OM Measurement",
    "http://www.opengis.net/def/observationType/OGC-OM/2.0/OM_Measurement",
    "http://www.opengis.net/def/observationType/OGC-OM/2.0/OM_CategoryObservation"
  "unitOfMeasurements": [
      "name": "degree Celsius",
      "symbol": "°C",
     "definition": "http://unitsofmeasure.org/ucum.html#para-30"
   },
      "name": "percent",
     "symbol": "%",
      "definition": "http://unitsofmeasure.org/ucum.html#para-29"
   },
      "name": "null",
      "symbol": "null",
      "definition": "null"
   }
 ],
  "observedArea": {
    "type": "Polygon",
    "coordinates": [
        [100, 0], [101, 0], [101, 1], [100, 1], [100, 0]
     1
    1
 },
  "phenomenonTime": "2014-03-01T13:00:00Z/2015-05-11T15:30:00Z",
  "resultTime": "2014-03-01T13:00:00Z/2015-05-11T15:30:00Z"
}
```

Example 33: an example ObservedProperties collection of the above MultiDatastream: Please note that the order of the elements in the value array match the order of the related Observations/result array as well as the order of the related unitOfMeasurements array.

```
"value": [
    {
      "@iot.id": 1,
      "@iot.selfLink": "http://example.org/v1.1/ObservedProperties(1)",
      "Datastreams@iot.navigationLink": "ObservedProperties(1)/Datastreams",
      "MultiDatastreams@iot.navigationLink": "ObservedProperties(1)/
MultiDatastreams",
      "description": "The dew point is the temperature at which the water vapor in a
sample
                      of air at constant barometric pressure condenses into liquid
water at the
                      same rate at which it evaporates. At temperatures below the dew
point, water
                      will leave the air.",
      "name": "Dew point temperature"
    },
      "@iot.id ": 2,
      "@iot.selfLink": "http://example.org/v1.1/ObservedProperties(2)",
      "Datastreams@iot.navigationLink": "ObservedProperties(2)/Datastreams",
      "MultiDatastreams@iot.navigationLink": "ObservedProperties(2)/
MultiDatastreams",
      "description": "Relative humidity (abbreviated RH) is the ratio of the partial
                      of water vapor to the equilibrium vapor pressure of water at the
same
                      temperature.",
      "name": "Relative Humidity"
    },
    {
      "@iot.id": 3,
      "@iot.selfLink": "http://example.org/v1.1/ObservedProperties(3)",
      "Datastreams@iot.navigationLink": "ObservedProperties(3)/Datastreams",
      "MultiDatastreams@iot.navigationLink": "ObservedProperties(3)/MultiDatastreams",
      "description": "Visibility is a measure of the distance at which an object or
light can
                      be clearly discerned. ",
      "name": "Visibility (Weather)"
    }
}
```

Example 34: an example Observation of the above MultiDatastream: Please note that the order of the elements in the result array match (1) the order of the related ObservedProperties (i.e., Observation(id)/MultiDatastreams(id)/ObservedProperties), (2) the order related of the unitOfMeasurements (i.e., Observation(id)/ array MultiDatastream(id)/unitOfMeasurements) related and (3) the order of the **multiObservationDataTypes** (i.e.,

Observation (id)/MultiDatastream (id)/multiObservation Data Types).

```
{
  "@iot.id": 1,
  "@iot.selfLink": "http://example.org/v1.1/Observations(1)",
  "FeatureOfInterest@iot.navigationLink": "Observations(1)/FeatureOfInterest",
  "MultiDatastream@iot.navigationLink": "Observations(1)/MultiDatastream",
  "phenomenonTime": "2014-12-31T11:59:59.00+08:00",
  "resultTime": "2014-12-31T11:59:59.00+08:00",
  "result": [
    25,
    65,
    "clear"
  ]
}
```

Chapter 13. SensorThings Data Array Extension

Requirements Class				
http://www.opengis.net/spec/iot_sensing/1.1/req/data-array				
Target Type	Web Service			
Requirement	http://www.opengis.net/spec/iot_sensing/1.1/req/data-array/data-array			

Req 43: data-array/data-array

To support the SensorThings data array extension, a service SHALL support the retrieval and creation of observations as defined in Chapter 13.

http://www.opengis.net/spec/iot_sensing/1.1/req/data-array/data-array

Similar to the SWE DataArray in the OGC SOS, SensorThings API also provides the support of dataArray (in addition to formatting every observation entity as a JSON object) to aggregate multiple Observation entities and reduce the request (e.g., POST) and response (e.g., GET) size. SensorThings mainly use dataArray in two scenarios: (1) get Observation entities in dataArray, and (2) create Observation entities with dataArray.

13.1. Retrieve a Datastream's Observation entities in dataArray

In SensorThings services, users are able to request for multiple Observation entities and format the entities in the dataArray format. When a SensorThings service returns a dataArray response, the service groups Observation entities by Datastream or MultiDatastream, which means the Observation entities that link to the same Datastream or the same MultiDatastream are aggregated in one dataArray.

13.1.1. Request

In order to request for dataArray, users must include the query option \$resultFormat=dataArray when requesting Observation entities. For example, http://example.org/v1.1/Observations?\$resultFormat=dataArray. The query options \$select, \$top, \$skip, \$count and \$orderby work the same as they would with a non-dataArray request, only the formatting of the result is different, as the Observations are grouped by (Multi)Datastream. The result can contain @iot.count and @iot.nextLink fields just like with normal requests for Observations. The \$expand query parameter is not allowed for dataArray requests.

13.1.2. Response

The response Observations in dataArray format contains the following properties.

Table 29. Properties of getting Observation entities in dataArray

Name	Definition	Data type	Multiplicity and use
Datastream or MultiDatastream	The navigationLink of the Datastream or the MultiDatastream entity used to group Observation entities in the dataArray.	navigationLink	One (mandatory)
components	An ordered array of Observation property names whose matched values are included in the dataArray.		One (mandatory)
dataArray	A JSON Array containing Observation entities. Each Observation entity is represented by the ordered property values, which match with the ordered property names in components.	JSON Array	One (mandatory)

Example 35: an example of getting Observation entities from a Datastream in dataArray result format:

```
GET /v1.1/Datastreams(1)/Observations?$resultFormat=dataArray
HTTP/1.1 200 OK
Host: www.example.org
Content-Type: application/json
{
  "@iot.nextLink":
"http://example.org/v1.1/Datastreams(1)/Observations?$resultFormat=dataArray&$skip=3",
  "@iot.count": 42,
  "value": [
    {
      "Datastream@iot.navigationLink": "http://example.org/v1.1/Datastreams(1)",
      "components": [
        "id",
        "phenomenonTime",
        "resultTime",
        "result"
      ],
      "dataArray": [
        Γ
          1,
          "2005-08-05T12:21:13Z",
          "2005-08-05T12:21:13Z",
          20
        ],
        Γ
          2,
          "2005-08-05T12:22:08Z",
          "2005-08-05T12:21:13Z",
        ],
        Γ
          3,
          "2005-08-05T12:22:54Z",
          "2005-08-05T12:21:13Z",
    }
  ]
}
```

Example 36: an example of getting Observation entities from a MultiDatastream in dataArray result format

```
GET /v1.1/MultiDatastreams(1)/Observations?$resultFormat=dataArray
HTTP/1.1 200 OK
Host: www.example.org
Content-Type: **application/json
```

```
"@iot.nextLink":
"http://example.org/v1.1/MultiDatastreams(1)/Observations?$resultFormat=dataArray&$ski
p=3",
  "@iot.count": 42,
  "value": [
      "MultiDatastream@iot.navigationLink":
"http://example.org/v1.1/MultiDatastreams(1)",
      "components": [
        "id",
        "phenomenonTime",
        "resultTime",
        "result"
      "dataArray": [
        1,
          "2010-12-23T11:20:00-0700",
          "2010-12-23T11:20:00-0700",
            10.2,
            65,
            "clear"
          ]
        ],
        2,
          "2010-12-23T11:22:08-0700",
          "2010-12-23T11:20:00-0700",
          Γ
            11.3,
            63,
            "clear"
          ]
        ],
        Γ
          3,
          "2010-12-23T11:22:54-0700",
          "2010-12-23T11:20:00-0700",
            9.8,
            67,
            "clear"
        ]
   }
 ]
}
```

13.2. Create Observation entities with dataArray

Besides creating Observation entities one by one with multiple HTTP POST requests, there is a need to create multiple Observation entities with a lighter message body in a single HTTP request. In this case, a sensing system can buffer multiple Observations and send them to a SensorThings service in one HTTP request. Here we propose an Action operation CreateObservations.

13.2.1. Request

Users can invoke the CreateObservations action by sending a HTTP POST request to the SERVICE_ROOT_URL/CreateObservations.

For example, http://example.org/v1.1/CreateObservations.

The message body aggregates Observations by Datastreams, which means all the Observations linked to one Datastream SHALL be aggregated in one JSON object. The parameters of each JSON object are shown in the following table.

As an Observation links to one FeatureOfInterest, to establish the link between an Observation and a FeatureOfInterest, users should include the FeatureOfInterest ids in the dataArray. If no FeatureOfInterest id presented, the FeatureOfInterest will be created based on the Location entities of the linked Thing entity by default.

Table 30. Properties of creating Observation entities with dataArray

Name	Definition	Data type	Multiplicity and use
Datastream	The unique identifier of the Datasteam linking to the group of Observation entities in the dataArray.	_	
components	An ordered array of Observation property names whose matched values are included in the dataArray. At least the phenomenonTime and result properties SHALL be included. To establish the link between an Observation and a FeatureOfInterest, the component name is "FeatureOfInterest/id" and the FeatureOfInterest ids should be included in the dataArray array. If no FeatureOfInterest id is presented, the FeatureOfInterest will be created based on the Location entities of the linked Thing entity by default.	of Observation property names	One (mandatory)

Name	Definition	Data type	Multiplicity and use
dataArray	A JSON Array containing Observations. Each Observation is represented by the ordered property values. The ordered property values match with the ordered property names in components.		One (mandatory)

Example 37: example of a request for creating Observation entities in dataArray

```
POST /v1.1/CreateObservations HTTP/1.1
Host: example.org/
Content-Type: application/json
[
  {
    "Datastream": {
      "@iot.id": 1
    },
    "components": [
      "phenomenonTime",
      "result",
      "FeatureOfInterest/id"
    ],
    "dataArray": [
        "2010-12-23T10:20:00-0700",
        1
      ],
        "2010-12-23T10:21:00-0700",
        30,
        1
    1
 },
    "Datastream": {
      "@iot.id": 2
    },
    "components": [
      "phenomenonTime",
      "result",
      "FeatureOfInterest/id"
    ],
    "dataArray": [
        "2010-12-23T10:20:00-0700",
        65,
        1
      ],
        "2010-12-23T10:21:00-0700",
        60,
        1
    ]
 }
]
```

13.2.2. Response

Upon successful completion the service SHALL respond with 201 Created. The response message body SHALL contain the URLs of the created Observation entities, where the order of URLs must match with the order of Observations in the dataArray from the request. In the case of the service having exceptions when creating individual observation entities, instead of responding with URLs, the service must specify "error" in the corresponding array element.

Example 38: an example of a response of creating Observation entities with dataArray

```
POST /v1.1/CreateObservations HTTP/1.1
201 Created
Host: example.org
Content-Type: application/json

[
    "http://examples.org/v1.1/Observations(1)",
    "error",
    "http://examples.org/v1.1/Observations(2)"
]
```

Chapter 14. SensorThings Sensing MQTT Extension

In addition to support HTTP protocol, a SensorThings service MAY support MQTT protocol to enhance the SensorThings service publish and subscribe capabilities. This section describes the SensorThings MQTT extension. To help a client find the MQTT endpoints of a SensorThings service, the endpoints of the service are documented in the serverSettings object of the landing page described in Section 9.2.1. If the service supports the MQTT extension, then the serverSettings object SHALL contain properties of type Object, with the names

http://www.opengis.net/spec/iot_sensing/1.0/req/receive-updates-via-mqtt/receive-updates

http://www.opengis.net/spec/iot_sensing/1.0/req/create-observations-via-mqtt/observations-creation

These Objects SHALL contain a property named endpoints of type Array. The JSON Array endpoints SHALL hold a list of URL Schemes that can be used to connect to the MQTT service, as seen in example 10 in Section 9.2.1. If the service supports both update-notification and observation-creation over MQTT, it may use different endpoints for the two services.

14.1. Create a SensorThings Observation with MQTT Publish

Requirements Class	
http://www.opengis.net/spec/iot_sensing/1.1/req/create-observations-via-mqtt	
Target Type	Web Service
Requirement	http://www.opengis.net/spec/iot_sensing/1.1/req/create-observations-viamqtt/observations-creation
Dependency	http://docs.oasis-open.org/mqtt/mqtt/v3.1.1/mqtt-v3.1.1.html

Req 44: create-observations-via-mqtt/observations-creation

To allow clients to create observations with MQTT Publish, a service SHALL support the creation of observations with MQTT as defined in Section 14.1.

 $http://www.opengis.net/spec/iot_sensing/1.1/req/create-observations-via-mqtt/observations-creation\\$

SensorThings MQTT extension provides the capability of creating Observation entity using MQTT

protocol. To create an Observation entity in MQTT, the client sends a MQTT Publish request to the SensorThings service and the MQTT topic is the Observations resource path prefixed with the service version number (for example, v1.1/0bservations). The MQTT application message contains a single valid Observation entity representation. Figure 4 contains the sequence diagram for creating Observation using MQTT publish as well as MQTT sending notifications for Observation creation.

Figure 4. Creating Observations using MQTT publish, and receive notifications for Observations with MQTT

If the MQTT topic for the Observation is a navigationLink from Datastream or FeatureOfInterest, the new Observation entity is automatically linked to that Datastream or FeatureOfInterest respectively.

Similar to creating Observations with HTTP POST, creating Observations with MQTT Publish follow the integrity constraints for creating Observation listed in Table 24. The two special cases defined in Req 33 are also applied in the case of creating Observations with MQTT Publish.

14.1.1. Link to existing entities when creating an Observation entity

To link to existing entities when creating an Observation entity with MQTT, the conditions in Req 34 is applied.

14.1.2. Create related entities when creating an Observation entity (deep insert)

To create related entities when creating an entity with MQTT, the condition in Req 35 is applied.

14.2. Receive updates with MQTT Subscribe

Requirements Class	
http://www.opengis.net/spec/iot_sensing/1.1/req/receive-updates-via-mqtt	
Target Type	Web Service
Requirement	http://www.opengis.net/spec/iot_sensing/1.1/req/receive-updates-via-mqtt/receive-updates
Dependency	http://docs.oasis-open.org/mqtt/mqtt/v3.1.1/mqtt-v3.1.1.html

Req 45: receive-updates-via-mqtt/receive-updates

To allow clients to receive notifications for the updates of SensorThings entities with MQTT, a service SHALL support the receiving updates with MQTT Subscribe as defined in Section 14.2.

http://www.opengis.net/spec/iot_sensing/1.1/req/receive-updates-via-mqtt/receive-updates

To receive notifications from a SensorThings service when some entities updated, a client can send a MQTT Subscribe request to the SensorThings service. SensorThings API defined the following four MQTT subscription use cases. Figure 5 contains the sequence diagram of receiving updates using MQTT Subscribe.

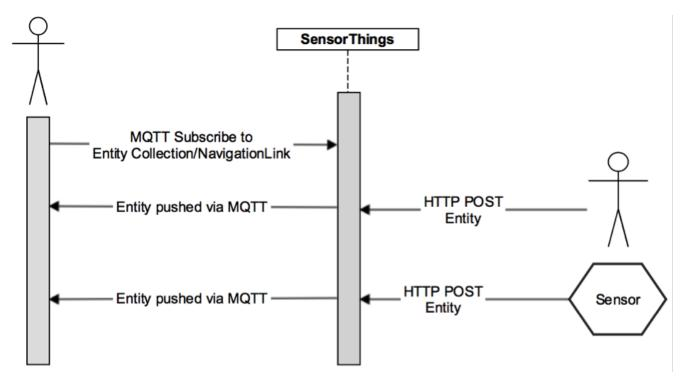


Figure 5. Sequence diagram for receiving updates using MQTT subscribe

14.2.1. Receive updates of a SensorThings entity set with MQTT Subscribe

MQTT Control Packet: Subscribe

Topic Pattern: SERVICE_VERSION/RESOURCE_PATH/COLLECTION_NAME

Example Topic: v1.1/Datastreams(1)/Observations

Response: When a new entity is added to the entity set (e.g., a new Observation created) or an existing entity of the entity set is updated, the service returns a complete JSON representation of the newly created or updated entity.

14.2.2. Receive updates of a SensorThings entity with MQTT Subscribe

MQTT Control Packet: Subscribe

Topic Pattern: SERVICE_VERSION/RESOURCE_PATH_TO_AN_ENTITY

Example Topic: v1.1/Datastreams(1)

Response: When a property of the subscribed entity is updated, the service returns a complete JSON representation of the updated entity.

14.2.3. Receive updates of a SensorThings entity's property with MQTT Subscribe

MQTT Control Packet: Subscribe

Topic Pattern: SERVICE_VERSION/RESOURCE_PATH_TO_AN_ENTITY/PROPERTY_NAME

Example Topic: v1.1/Datastreams(1)/observedArea

Response: When the value of the subscribed property is changed, the service returns a JSON object. The returned JSON object follows as defined in Section 9.2.4.

Example 39: an example response of receiving updates of an entity's property with MQTT Subscribe. The example shows a sample response of the following MQTT topic subscription: v1.1/Datastreams(1)/description

```
{
    "description": "This is an updated description of a thing"
}
```

14.2.4. Receive updates of the selected properties of the newly created entities or updated entities of a SensorThings entity set with MQTT Subscribe

MQTT Control Packet: Subscribe

Topic Pattern:

SERVICE VERSION/RESOURCE PATH/COLLECTION NAME?\$select=PROPERTY 1,PROPERTY 2,...

Response: When a new entity is added to an entity set or an existing entity is updated (e.g., a new Observation created or an existing Observation is updated), the service returns a JSON representation of the selected properties of the newly created or updated entity.

Note: In the case of an entity's property is updated, it is possible that the selected properties are not the updated property, so that the returned JSON does not reflect the update.

Example 40: an example response of receiving updates of the selected property of an entity set with MQTT Subscribe. The example shows a sample response of the following MQTT topic subscription: v1.1/Datastreams(1)/Observations?\$select=phenomenonTime,result

```
{
    "result": 45,
    "phenonmenonTime": "2015-02-05T17:00:00Z"
}
```

Annex A: Conformance Class Abstract Test Suite (Normative)

A.1. SensorThings Read (Core) Tests

This section contains the conformance classes for the SensorThings API Read (Core). The SensorThings API service needs to pass all the conformance tests defined in this section.

A.1.1 Conformance class: SensorThings API Entity Control Information	
Conformance class id:	http://www.opengis.net/spec/iot_sensing/1.1/conf/datamodel/entity-control-information
Test: Common Control	Information
Test id	http://www.opengis.net/spec/iot_sensing/1.1/conf/datamodel/entity-control-information/common-control-information
Requirements	1. http://www.opengis.net/spec/iot_sensing/1.1/req/datamodel/entity-control-information/common-control-information
Test purpose	Check if each entity has the common control information as defined in the requirement http://www.opengis.net/spec/iot_sensing/1.1/req/datamodel/entity-control-information/common-control-information.
Test method	Inspect the full JSON object of the entity sets (<i>i.e.</i> , without \$select) to identify, if each entity has the common control information defined in the above requirement and the service sends appropriate responses as defined in this specification.

A.1.2 Conformance class: SensorThings API Thing Entity	
Conformance class id:	http://www.opengis.net/spec/iot_sensing/1.1/conf/datamodel/thing
Test: Thing Entity	
Test id	http://www.opengis.net/spec/iot_sensing/1.1/conf/datamodel/thing/thing-valid

A.1.2 Conformance class: SensorThings API Thing Entity	
Requirements	2. http://www.opengis.net/spec/iot_sensing/1.1/req/datamodel/thing/properties 3. http://www.opengis.net/spec/iot_sensing/1.1/req/datamodel/thing/relations
Test purpose	Check if each Thing entity has the mandatory properties and mandatory relations as defined in this specification.
Test method	Inspect the full JSON object of the Thing entity sets (<i>i.e.</i> , without \$select) to identify, if each entity has the mandatory properties defined in the corresponding requirement. Inspect the full JSON object of each Thing entity set (<i>i.e.</i> , without using the \$select query option) to identify, if each entity has the mandatory relations (<i>i.e.</i> , @iot.navigationLink) defined in the corresponding requirement.

A.1.3 Conformance class: SensorThings API Location Entity	
Conformance class id:	http://www.opengis.net/spec/iot_sensing/1.1/conf/datamodel/location
Test: Location Entity	
Test id	http://www.opengis.net/spec/iot_sensing/1.1/conf/datamodel/location/location-valid
Requirements	4. http://www.opengis.net/spec/iot_sensing/1.1/req/datamodel/location/properties 5. http://www.opengis.net/spec/iot_sensing/1.1/req/datamodel/location/relations
Test purpose	Check if each Location entity has the mandatory properties and mandatory relations as defined in this specification.

A.1.3 Conformance class: SensorThings API Location Entity	
Test method	Inspect the full JSON object of the Location entity sets (<i>i.e.</i> , without \$select) to identify, if each entity has the mandatory properties defined in the corresponding requirement. Inspect the full JSON object of each Location entity set (<i>i.e.</i> , without using the \$select query option) to identify, if each entity has the mandatory relations (<i>i.e.</i> , @iot.navigationLink) defined in the corresponding requirement.

A.1.4 Conformance cla	A.1.4 Conformance class: SensorThings API HistoricalLocation Entity	
Conformance class id:	http://www.opengis.net/spec/iot_sensing/1.1/conf/datamodel/historical-location	
Test: Historicalocation	Entity	
Test id	http://www.opengis.net/spec/iot_sensing/1.1/conf/datamodel/historical-location/historical-location-valid	
Requirements	 6. http://www.opengis.net/spec/iot_sensing/1.1/req/datamodel/historical-location/properties 7. http://www.opengis.net/spec/iot_sensing/1.1/req/datamodel/historical-location/relations 	
Test purpose	Check if each Historicalocation entity has the mandatory properties and mandatory relations as defined in this specification.	
Test method	Inspect the full JSON object of the Historicalocation entity sets (<i>i.e.</i> , without \$select) to identify, if each entity has the mandatory properties defined in the corresponding requirement. Inspect the full JSON object of each Historicalocation entity set (<i>i.e.</i> , without using the \$select query option) to identify, if each entity has the mandatory relations (<i>i.e.</i> , @iot.navigationLink) defined in the corresponding requirement.	

A.1.5 Conformance class: SensorThings API Datastream Entity		
Conformance class id:	http://www.opengis.net/spec/iot_sensing/1.1/conf/datamodel/datastream	
Test: Datastream Entity		
Test id	http://www.opengis.net/spec/iot_sensing/1.1/conf/datamodel/datastream/d atastream-valid	

A.1.5 Conformance	A.1.5 Conformance class: SensorThings API Datastream Entity	
Requirements	9. http://www.opengis.net/spec/iot_sensing/1.1/req/datamodel/datastream/pr operties 10. http://www.opengis.net/spec/iot_sensing/1.1/req/datamodel/datastream/re lations	
Test purpose	Check if each Datastream entity has the mandatory properties and mandatory relations as defined in this specification.	
Test method	Inspect the full JSON object of the Datastream entity sets (<i>i.e.</i> , without \$select) to identify, if each entity has the mandatory properties defined in the corresponding requirement. Inspect the full JSON object of each Datastream entity set (<i>i.e.</i> , without using the \$select query option) to identify, if each entity has the mandatory relations (<i>i.e.</i> , @iot.navigationLink) defined in the corresponding requirement.	

A.1.6 Conformance class: SensorThings API Sensor Entity	
Conformance class id:	http://www.opengis.net/spec/iot_sensing/1.1/conf/datamodel/sensor
Test: Sensor Entity	
Test id	http://www.opengis.net/spec/iot_sensing/1.1/conf/datamodel/sensor/sensor-valid
Requirements	11. http://www.opengis.net/spec/iot_sensing/1.1/req/datamodel/sensor/proper ties 12. http://www.opengis.net/spec/iot_sensing/1.1/req/datamodel/sensor/relations
Test purpose	Check if each Sensor entity has the mandatory properties and mandatory relations as defined in this specification.

A.1.6 Conformance class: SensorThings API Sensor Entity	
Test method	Inspect the full JSON object of the Sensor entity sets (<i>i.e.</i> , without \$select) to identify, if each entity has the mandatory properties defined in the corresponding requirement. Inspect the full JSON object of each Sensor entity set (<i>i.e.</i> , without using the \$select query option) to identify, if each entity has the mandatory relations (<i>i.e.</i> , @iot.navigationLink) defined in the corresponding requirement.

A.1.7 Conformance cla	ss: SensorThings API ObservedProperty Entity
Conformance class id:	http://www.opengis.net/spec/iot_sensing/1.1/conf/datamodel/observed-property
Test: ObservedPropert	y Entity
Test id	http://www.opengis.net/spec/iot_sensing/1.1/conf/datamodel/observed-property/observed-property-valid
Requirements	 http://www.opengis.net/spec/iot_sensing/1.1/req/datamodel/observed-property/properties http://www.opengis.net/spec/iot_sensing/1.1/req/datamodel/observed-property/relations
Test purpose	Check if each ObservedProperty entity has the mandatory properties and mandatory relations as defined in this specification.
Test method	Inspect the full JSON object of the ObservedProperty entity sets (<i>i.e.</i> , without \$select) to identify, if each entity has the mandatory properties defined in the corresponding requirement. Inspect the full JSON object of each ObservedProperty entity set (<i>i.e.</i> , without using the \$select query option) to identify, if each entity has the mandatory relations (<i>i.e.</i> , @iot.navigationLink) defined in the corresponding requirement.

A.1.8 Conformance class: SensorThings API Observation Entity		
Conformance class id:	http://www.opengis.net/spec/iot_sensing/1.1/conf/datamodel/observation	
Test: Observation Entity		
Test id	http://www.opengis.net/spec/iot_sensing/1.1/conf/datamodel/observation/observation-valid	

A.1.8 Conformance class: SensorThings API Observation Entity	
Requirements	15. http://www.opengis.net/spec/iot_sensing/1.1/req/datamodel/observation/p roperties 16. http://www.opengis.net/spec/iot_sensing/1.1/req/datamodel/observation/r elations
Test purpose	Check if each Observation entity has the mandatory properties and mandatory relations as defined in this specification.
Test method	Inspect the full JSON object of the Observation entity sets (<i>i.e.</i> , without \$select) to identify, if each entity has the mandatory properties defined in the corresponding requirement. Inspect the full JSON object of each Observation entity set (<i>i.e.</i> , without using the \$select query option) to identify, if each entity has the mandatory relations (<i>i.e.</i> , @iot.navigationLink) defined in the corresponding requirement.

A.1.9 Conformance class: SensorThings API FeatureOfInterest Entity		
Conformance class id:	http://www.opengis.net/spec/iot_sensing/1.1/conf/datamodel/feature-of-interest	
Test: FeatureOfInterest Entity		
Test id	http://www.opengis.net/spec/iot_sensing/1.1/conf/datamodel/feature-of-interest/feature-of-interest-valid	
Requirements	17. http://www.opengis.net/spec/iot_sensing/1.1/req/datamodel/feature-of-interest/properties 18. http://www.opengis.net/spec/iot_sensing/1.1/req/datamodel/feature-of-interest/relations	
Test purpose	Check if each FeatureOfInterest entity has the mandatory properties and mandatory relations as defined in this specification.	

A.1.9 Conformance class: SensorThings API FeatureOfInterest Entity	
Test method	Inspect the full JSON object of the FeatureOfInterest entity sets (<i>i.e.</i> , without \$select) to identify, if each entity has the mandatory properties defined in the corresponding requirement.
	Inspect the full JSON object of each FeatureOfInterest entity set (<i>i.e.</i> , without using the \$select query option) to identify, if each entity has the mandatory relations (<i>i.e.</i> , @iot.navigationLink) defined in the corresponding requirement.

A.1.10 Conformance class: SensorThings API Resource Path	
Conformance class id:	http://www.opengis.net/spec/iot_sensing/1.1/conf/resource-path
Test: Resource Path	
Test id	http://www.opengis.net/spec/iot_sensing/1.1/conf/resource-path/resource-path-to-entities
Requirements	19. http://www.opengis.net/spec/iot_sensing/1.1/req/resource-path/resource-path-to-entities
Test purpose	Check if the service supports all the resource path usages as defined in the requirement http://www.opengis.net/spec/iot_sensing/1.1/req/resource-path/resource-path-to-entities.
Test method	Inspect the service to identify, if each resource path usage has been implemented property.

A.2. SensorThings API Filtering Extension Tests

This section contains the conformance classes for the SensorThings API filtering extension. That means a SensorThings API service that allows clients to further filter data with query options needs to pass the conformance tests defined in this section.

A.2.1 Conformance class: SensorThings API Request Data with Filters

Conformance class id: http://www.opengis.net/spec/iot_sensing/1.1/conf/request-data

- 1. http://www.opengis.net/spec/iot_sensing/1.1/conf/datamodel/entity-control-information
- 2. http://www.opengis.net/spec/iot_sensing/1.1/conf/datamodel/thing
- 3. http://www.opengis.net/spec/iot_sensing/1.1/conf/datamodel/location
- 4. http://www.opengis.net/spec/iot_sensing/1.1/conf/datamodel/historical-location
- 5. http://www.opengis.net/spec/iot_sensing/1.1/conf/datamodel/datastream
- 6. http://www.opengis.net/spec/iot_sensing/1.1/conf/datamodel/sensor
- 7. http://www.opengis.net/spec/iot_sensing/1.1/conf/datamodel/observed-property
- 8. http://www.opengis.net/spec/iot_sensing/1.1/conf/datamodel/observation
- 9. http://www.opengis.net/spec/iot_sensing/1.1/conf/datamodel/feature-of-interest
- 10. http://www.opengis.net/spec/iot_sensing/1.1/conf/resource-path

A.2.1.1 Test: Query Option Order		
Test id	http://www.opengis.net/spec/iot_sensing/1.1/conf/request-data/order	
Requirements	22. http://www.opengis.net/spec/iot_sensing/1.1/req/request-data/order	
Test purpose	Check if the results of the service requests are as if the system query options were evaluated in the order as defined in this specification.	
Test method	Send a query includes the query options listed in requirement http://www.opengis.net/spec/iot_sensing/1.1/req/request-data/order, and check if the results are evaluated according to the order defined in this specification.	

A.2.1.2 Test: Request Data with \$expand and \$select	
Test id	http://www.opengis.net/spec/iot_sensing/1.1/conf/request-data/expand-and-select

Requirements	23. http://www.opengis.net/spec/iot_sensing/1.1/req/request-data/expand 24. http://www.opengis.net/spec/iot_sensing/1.1/req/request-data/select
Test purpose	Check if the service supports \$expand and \$select as defined in this specification.
Test method	Send requests with \$expand following the different usages as defined in the requirement http://www.opengis.net/spec/iot_sensing/1.1/req/request-data/expand, check if the server returns appropriate result as defined in this specification.
	Send requests with the \$select option following the different usages as defined in the requirement http://www.opengis.net/spec/iot_sensing/1.1/req/request-data/select, check if the server returns appropriate result as defined in this specification.

A.2.1.3 Test: Query Option Response Code	
Test id	http://www.opengis.net/spec/iot_sensing/1.1/conf/request-data/status-codes
Requirements	20. http://www.opengis.net/spec/iot_sensing/1.1/req/request-data/status-code 21. http://www.opengis.net/spec/iot_sensing/1.1/req/request-data/query-status-code
Test purpose	Check when a client requests an entity that is not available in the service, if the service responds with 404 Not Found or 410 Gone as defined in the requirement http://www.opengis.net/spec/iot_sensing/1.1/req/request-data/status-code Check when a client use a query option that doesn't support by the service, if the service fails the request and responds with 501 NOT Implemented as defined in the requirement http://www.opengis.net/spec/iot_sensing/1.1/req/request-data/query-status-code.
Test method	Send a HTTP request for an entity that is not available in the service, check if the server returns 404 Not Found or 410 Gone. (If applicable) Send a query with a query option that is not supported by the service, check if the server returns 501 Not Implemented.

A.2.1.4 Test: Sorting Query Option

Test id	http://www.opengis.net/spec/iot_sensing/1.1/conf/request-data/sorting
Requirements	25. http://www.opengis.net/spec/iot_sensing/1.1/req/request-data/orderby
Test purpose	Check if the service supports the \$orderby query option as defined in this specification.
Test method	Send a query with the \$orderby query option, check if the server returns appropriate result as defined in this specification.

A.2.1.5 Test: Client-driven Pagination Query Option	
Test id	http://www.opengis.net/spec/iot_sensing/1.1/conf/request-data/client-driven-pagination
Requirements	26. http://www.opengis.net/spec/iot_sensing/1.1/req/request-data/top 27. http://www.opengis.net/spec/iot_sensing/1.1/req/request-data/skip 28. http://www.opengis.net/spec/iot_sensing/1.1/req/request-data/count
Test purpose	Check if the service supports the \$top, \$skip and \$count query option as defined in this specification.
Test method	Send a query with the \$top query option, check if the server returns appropriate result as defined in this specification. Send a query with the \$skip query option, check if the server returns appropriate result as defined in this specification. Send a query with the \$count query option, check if the server returns appropriate result as defined in this specification.

A.2.1.6 Test: Filter Query Option		
Test id	http://www.opengis.net/spec/iot_sensing/1.1/conf/request-data/filter-query-options	
Requirements	29. http://www.opengis.net/spec/iot_sensing/1.1/req/request-data/filter http://www.opengis.net/spec/iot_sensing/1.1/req/request-data/built-in-filter-operations http://www.opengis.net/spec/iot_sensing/1.1/req/request-data/built-in-query-functions	30.

Test purpose	Check if the service supports the \$filter query option, the built-in filter operators, the built-in filter functions and implements the correct operator precedence as defined in this specification.
Test method	Send a query with the \$filter query option, check if the server returns appropriate result as defined in this specification. Send a query with the \$filter query option for each built-in filter operator, check if the server returns appropriate result as defined in this specification. Send a query with the \$filter query option for each combination of two built-in filter operators with adjacent operator precedence, check if the server returns appropriate result as defined in this specification. Send a query with the \$filter query option for each built-in filter function, check if the server returns appropriate result as defined in this specification.

A.2.1.7 Test: Server-driven Pagination	
Test id	http://www.opengis.net/spec/iot_sensing/1.1/conf/request-data/server-driven-pagination
Requirements	32. http://www.opengis.net/spec/iot_sensing/1.1/req/request-data/pagination
Test purpose	Check if the service supports the server-driven pagination as defined in the requirement http://www.opengis.net/spec/iot_sensing/1.1/req/request-data/pagination.
Test method	Send a query to list all entities of an entity set, check if the server returns a subset of the requested entities as defined in this specification.

A.3. SensorThings API Create-Update-Delete Extension Tests

This section contains the conformance classes for the SensorThings API create-update-delete extension. That means a SensorThings API service that allows clients to create/update/delete entities needs to pass the conformance tests defined in this section.

A.3.1 Conformance class: SensorThings API Create-Update-Delete	
Conformance class id:	http://www.opengis.net/spec/iot_sensing/1.1/conf/create-update-delete

- 1. http://www.opengis.net/spec/iot_sensing/1.1/conf/datamodel/entity-control-information
- 2. http://www.opengis.net/spec/iot_sensing/1.1/conf/datamodel/thing
- 3. http://www.opengis.net/spec/iot_sensing/1.1/conf/datamodel/location
- 4. http://www.opengis.net/spec/iot_sensing/1.1/conf/datamodel/historical-location
- 5. http://www.opengis.net/spec/iot_sensing/1.1/conf/datamodel/datastream
- 6. http://www.opengis.net/spec/iot_sensing/1.1/conf/datamodel/sensor
- 7. http://www.opengis.net/spec/iot_sensing/1.1/conf/datamodel/observed-property
- 8. http://www.opengis.net/spec/iot_sensing/1.1/conf/datamodel/observation
- 9. http://www.opengis.net/spec/iot_sensing/1.1/conf/datamodel/feature-of-interest
- 10. http://www.opengis.net/spec/iot_sensing/1.1/conf/resource-path

A.3.1.1 Test: Sensing	g Entity Creation
Test id	http://www.opengis.net/spec/iot_sensing/1.1/conf/create-update-delete/sensing-entity-creation
Requirements	33. http://www.opengis.net/spec/iot_sensing/1.1/req/create-update-delete/create-entity
	34. http://www.opengis.net/spec/iot_sensing/1.1/req/create-update-delete/link-to-existing-entities
	35. http://www.opengis.net/spec/iot_sensing/1.1/req/create-update-delete/deep-insert
	36. http://www.opengis.net/spec/iot_sensing/1.1/req/create-update-delete/deep-insert-status-code
	8. http://www.opengis.net/spec/iot_sensing/1.1/req/create-update-delete/historical-location-auto-creation

Test purpose Check if the service supports the creation of entities as defined in this specification. For each SensorThings entity type creates an entity instance by following the integrity constraints of Table 24 and creating the related entities with a single request (i.e., deep insert), check if the entity instance is successfully created and the server responds as defined in this

specification.

Create an entity instance and its related entities with a deep insert request that does not conform to the specification (e.g., missing a mandatory property), check if the service fails the request without creating any entity within the deep insert request and responds the appropriate HTTP status code.

For each SensorThings entity type issue an entity creation request that does not follow the integrity constraints of Table 24 with deep insert, check if the service fails the request without creating any entity within the deep insert request and responds the appropriate HTTP status code.

For each SensorThings entity type creates an entity instance by linking to existing entities with a single request, check if the server responds as defined in this specification.

For each SensorThings entity type creates an entity instance that does not follow the integrity constraints of Table 24 by linking to existing entities with a single request, check if the server responds as defined in this specification.

Create an Observation entity for a Datastream without any Observations and the Observation creation request does not create a new or linking to an existing FeatureOfInterest, check if the service creates a new FeatureOfInterest for the created Observation with the location property of the Thing's Location entity.

Create an Observation entity for a Datastream that already has Observations and the Observation creation request does not create a new or linking to an existing FeatureOfInterest, check if the service automatically links the newly created Observation with an existing FeatureOfInterest whose location property is from the Thing's Location entity.

Create an Observation entity and the Observation creation request does not include resultTime, check if the resultTime property is created with a null value.

Create a Location for a Thing entity, check if the Thing has a HistoricalLocation created by the service according to the Location entity.

A.3.1.2 Test: Sensing	g Entity Update
Test id	http://www.opengis.net/spec/iot_sensing/1.1/conf/create-update-delete/update-entity
Requirements	37. http://www.opengis.net/spec/iot_sensing/1.1/req/create-update-delete/update-entity
Test purpose	Check if the service supports the update of entities as defined in this specification.
Test method	For each SensorThings entity type send an update request with PATCH check (1) if the properties provided in the payload corresponding to updatable properties replace the value of the corresponding property in the entity and (2) if the missing properties of the containing entity or complex property are not directly altered.
	(Where applicable) For each SensorThings entity type send an update request with PUT, check if the service responds as defined in Section 10.3.
	For each SensorThings entity type send an update request with PATCE that contains related entities as inline content, check if the service fails the request and returns appropriate HTTP status code.
	For each SensorThings entity type send an update request with PATCE that contains binding information for navigation properties, check if the service updates the navigationLink accordingly.

A.3.1.3 Test: Sensing Entity Deletion	
Test id	http://www.opengis.net/spec/iot_sensing/1.1/conf/create-update-delete/sensing-entity-deletion
Requirements	38. http://www.opengis.net/spec/iot_sensing/1.1/req/create-update-delete/delete-entity
Test purpose	Check if the service supports the deletion of entities as defined in Section 10.4.
Test method	Delete an entity instance, and check if the service responds as defined in Section 10.4.

A.4. SensorThings API Batch Request Extension Tests

This section contains the conformance classes for the SensorThings API batch request extension. That means a SensorThings API service that allows clients to send a single HTTP request that groups multiple requests needs to pass the conformance tests defined in this section.

A.4.1 Conformance class: SensorThings API Batch Request

Conformance class id: http://www.opengis.net/spec/iot_sensing/1.1/conf/batch-request

- 1. http://www.opengis.net/spec/iot_sensing/1.1/conf/datamodel/entity-control-information
- 2. http://www.opengis.net/spec/iot_sensing/1.1/conf/datamodel/thing
- 3. http://www.opengis.net/spec/iot_sensing/1.1/conf/datamodel/location
- 4. http://www.opengis.net/spec/iot_sensing/1.1/conf/datamodel/historical-location
- 5. http://www.opengis.net/spec/iot_sensing/1.1/conf/datamodel/datastream
- 6. http://www.opengis.net/spec/iot_sensing/1.1/conf/datamodel/sensor
- 7. http://www.opengis.net/spec/iot_sensing/1.1/conf/datamodel/observed-property
- 8. http://www.opengis.net/spec/iot_sensing/1.1/conf/datamodel/observation
- 9. http://www.opengis.net/spec/iot_sensing/1.1/conf/datamodel/feature-of-interest
- 10. http://www.opengis.net/spec/iot_sensing/1.1/conf/resource-path

A.4.1.1 Test: Batch Request	
Test id	http://www.opengis.net/spec/iot_sensing/1.1/conf/batch-request/batch-request
Requirements	39. http://www.opengis.net/spec/iot_sensing/1.1/req/batch-request/batch-request
Test purpose	Check if the service supports the batch request as defined in Chapter 11.
Test method	Submit batch requests according to the examples listed in Chapter 11, check if the service responds as defined in this specification.

A.5. SensorThings API MultipleDatastream Tests

This section contains the conformance classes for the SensorThings API MultiDatastream extension. That means a SensorThings API service that allows clients to group a collection of observations' results into an array (*i.e.*, a complex result type) needs to pass the conformance tests defined in this section.

A.5.1 Conformance class: SensorThings API MultiDatastream

Conformance class id: http://www.opengis.net/spec/iot_sensing/1.1/conf/multi-datastream

- 1. http://www.opengis.net/spec/iot_sensing/1.1/conf/datamodel/entity-control-information
- 2. http://www.opengis.net/spec/iot_sensing/1.1/conf/datamodel/thing
- 3. http://www.opengis.net/spec/iot_sensing/1.1/conf/datamodel/location
- 4. http://www.opengis.net/spec/iot_sensing/1.1/conf/datamodel/historical-location
- 5. http://www.opengis.net/spec/iot_sensing/1.1/conf/datamodel/datastream
- 6. http://www.opengis.net/spec/iot_sensing/1.1/conf/datamodel/sensor
- 7. http://www.opengis.net/spec/iot_sensing/1.1/conf/datamodel/observed-property
- 8. http://www.opengis.net/spec/iot_sensing/1.1/conf/datamodel/observation
- 9. http://www.opengis.net/spec/iot_sensing/1.1/conf/datamodel/feature-of-interest
- 10. http://www.opengis.net/spec/iot_sensing/1.1/conf/resource-path

A.5.1.1 Test: SensorThings API MultiDatastream	
Test id	http://www.opengis.net/spec/iot_sensing/1.1/conf/multi-datastream/multi-datastream-valid
Requirements	40. http://www.opengis.net/spec/iot_sensing/1.1/req/multi-datastream/properties 41. http://www.opengis.net/spec/iot_sensing/1.1/req/multi-datastream/relations 42. http://www.opengis.net/spec/iot_sensing/1.1/req/multi-datastream/constraints
Test purpose	Check if the service's MultiDatastream entity has the mandatory properties and relations as defined in this specification.

Test method	Inspect the full JSON object of a MultiDatastream entity (i.e., without
	\$select) to identify, if each entity has the mandatory properties and
	relations, and fulfill the constraints defined in the corresponding
	requirements.

A.6. SensorThings API Data Array Extension

This section contains the conformance classe for the SensorThings API data array extension. That means a SensorThings API service that allows clients to request the compact data array encoding defined in this specification needs to pass the conformance tests defined in this section.

A.6.1 Conformance class: SensorThings API Data Array	
Conformance class id:	http://www.opengis.net/spec/iot_sensing/1.1/conf/data-array

- 1. http://www.opengis.net/spec/iot_sensing/1.1/conf/datamodel/entity-control-information
- 2. http://www.opengis.net/spec/iot_sensing/1.1/conf/datamodel/thing
- 3. http://www.opengis.net/spec/iot_sensing/1.1/conf/datamodel/location
- 4. http://www.opengis.net/spec/iot_sensing/1.1/conf/datamodel/historical-location
- 5. http://www.opengis.net/spec/iot_sensing/1.1/conf/datamodel/datastream
- 6. http://www.opengis.net/spec/iot_sensing/1.1/conf/datamodel/sensor
- 7. http://www.opengis.net/spec/iot_sensing/1.1/conf/datamodel/observed-property
- 8. http://www.opengis.net/spec/iot_sensing/1.1/conf/datamodel/observation
- 9. http://www.opengis.net/spec/iot_sensing/1.1/conf/datamodel/feature-of-interest
- 10. http://www.opengis.net/spec/iot_sensing/1.1/conf/resource-path

A.6.1.1 Test: SensorThings API Sensing Data Array	
Test id	http://www.opengis.net/spec/iot_sensing/1.1/conf/data-array/data-array-valid
Requirements	43. http://www.opengis.net/spec/iot_sensing/1.1/req/data-array/data-array
Test purpose	Check if the service supports the data array extension as defined in Chapter 13.
Test method	Issue a GET request for Datastreams (and MultiDatastreams if applicable) that includes the query option "\$resultFormat=dataArray", and then inspect the returned JSON to identify if it fulfills the data array format as defined in Chapter 13. Create Observations for at least two Datastreams by using the data array format as defined in Chapter 13. Inspect the response code and returned
	JSON to identify if it fulfills the response as defined in Chapter 13.

A.7. SensorThings API Observation Creation via MQTT Extension Tests

This section contains the conformance class for the SensorThings API Observation creation extension. That means a SensorThings API service that allows clients to create Observations via MQTT needs to pass the conformance tests defined in this section.

A.7.1 Conformance class: SensorThings API Observation Creation via MQTT			
Conformance class id: http://www.opengis.net/spec/iot_sensing/1.1/conf/create-observations			
	mqtt		

- 1. http://www.opengis.net/spec/iot_sensing/1.1/conf/datamodel/entity-control-information
- 2. http://www.opengis.net/spec/iot_sensing/1.1/conf/datamodel/thing
- 3. http://www.opengis.net/spec/iot_sensing/1.1/conf/datamodel/location
- 4. http://www.opengis.net/spec/iot_sensing/1.1/conf/datamodel/historical-location
- 5. http://www.opengis.net/spec/iot_sensing/1.1/conf/datamodel/datastream
- 6. http://www.opengis.net/spec/iot_sensing/1.1/conf/datamodel/sensor
- 7. http://www.opengis.net/spec/iot_sensing/1.1/conf/datamodel/observed-property
- 8. http://www.opengis.net/spec/iot_sensing/1.1/conf/datamodel/observation
- 9. http://www.opengis.net/spec/iot_sensing/1.1/conf/datamodel/feature-of-interest
- 10. http://www.opengis.net/spec/iot_sensing/1.1/conf/resource-path
- 11. http://www.opengis.net/spec/iot_sensing/1.1/conf/create-update-delete

A.7.1.1 Test: SensorThings API Observation Creation via MQTT			
Test id	http://www.opengis.net/spec/iot_sensing/1.1/conf/create-observations-via-mqtt/observation-creation		
Requirements	44. http://www.opengis.net/spec/iot_sensing/1.1/req/create-observations-via-mqtt/observations-creation		
Test purpose	Check if the service supports the creation and update of entities via MQTT as defined in Section 14.1.		
Test method	Create an Observation entity instance containing binding information for navigation properties using MQTT Publish, check if the server responds as defined in Section 14.1.		

A.8. SensorThings API Receiving Updates via MQTT Extension Tests

This section contains the conformance class for the SensorThings API receiving updates extension. That means a SensorThings API service that allows clients to receive notifications regarding updates of entities via MQTT needs to pass the conformance tests defined in this section.

A.8.1 Conformance class: SensorThings API Receiving Updates via MQTT			
Conformance class id:	http://www.opengis.net/spec/iot_sensing/1.1/conf/receive-updates-via-		
	mqtt		

- 1. http://www.opengis.net/spec/iot_sensing/1.1/conf/datamodel/entity-control-information
- 2. http://www.opengis.net/spec/iot_sensing/1.1/conf/datamodel/thing
- 3. http://www.opengis.net/spec/iot_sensing/1.1/conf/datamodel/location
- 4. http://www.opengis.net/spec/iot_sensing/1.1/conf/datamodel/historical-location
- 5. http://www.opengis.net/spec/iot_sensing/1.1/conf/datamodel/datastream
- 6. http://www.opengis.net/spec/iot_sensing/1.1/conf/datamodel/sensor
- 7. http://www.opengis.net/spec/iot_sensing/1.1/conf/datamodel/observed-property
- 8. http://www.opengis.net/spec/iot_sensing/1.1/conf/datamodel/observation
- 9. http://www.opengis.net/spec/iot_sensing/1.1/conf/datamodel/feature-of-interest
- 10. http://www.opengis.net/spec/iot_sensing/1.1/conf/resource-path
- 11. http://www.opengis.net/spec/iot_sensing/1.1/conf/create-update-delete

A.8.1.1 Test: SensorThings API Receiving Updates via MQTT			
Test id	http://www.opengis.net/spec/iot_sensing/1.1/conf/receive-updates-via-mqtt/receive-updates		
Requirements	45. http://www.opengis.net/spec/iot_sensing/1.1/req/receive-updates-via-mqtt/receive-updates		
Test purpose	Check if a client can receive notifications for the updates of a SensorThings entity set or an individual entity with MQTT.		

Test method

Subscribe to an entity set with MQTT Subscribe. Then create a new entity of the subscribed entity set. Check if a complete JSON representation of the newly created entity through MQTT is received.

Subscribe to an entity set with MQTT Subscribe. Then update an existing entity of the subscribed entity set. Check if a complete JSON representation of the updated entity through MQTT is received.

Subscribe to an entity's property with MQTT Subscribe. Then update the property with PATCH. Check if the JSON object of the updated property is received.

Subscribe to multiple properties of an entity set with MQTT Subscribe. Then create a new entity of the entity set. Check if a JSON object of the subscribed properties is received.

Subscribe to multiple properties of an entity set with MQTT Subscribe. Then update an existing entity of the entity set with PATCH. Check if a JSON object of the subscribed properties is received.

Annex B: Revision history

Date	Release	Author	Paragraph modified	Description
2018-10-12	1.1	Steve Liang	Many	Properties field is added to all the entities.
2018-10-15	1.1	Hylke van der Schaaf	9.3.3.5.2 Built-in query functions	Added three- parameter substring function.
2018-10-16	1.1	Hylke van der Schaaf	9.3.3.5.1. Built-in filter operations; A.2.1.6 Test: Filter Query Option	Specify operator precedence
2018-12-07	1.1	Hylke van der Schaaf	9.3.3.1 \$orderby	Removed reference to ordering by a "type cast".
2019-04-11	1.1	Hylke van der Schaaf	9.2.1 Usage 1: no resource path	Add serverSettings property in response of SERVICE_ROOT_U RI requests.
2019-04-29	1.1	Brian Miles	10.4. Delete an entity	Add integrity contraint between Things and HistoricalLocation s removal.
2019-04-29	1.1	Brian Miles	9.2.7. Usage 7: address to an associationLink	Fix inconsistencies in definition of @iot.selfLink property.
2019-05-02	1.1	Hylke van der Schaaf	8.2.3. HistoricalLocation	Location of a Thing can not be updated 'in the past'.
2019-08-01	1.1	Brian Miles	8.2.2. Location; 8.2.8 FeatureOfInterest	Update GeoJSON MIME type to application/geo+js on.

Date	Release	Author	Paragraph modified	Description
2019-08-01	1.1	Brian Miles	8.2.2. Location	Correct the description of GeoJSON as using a 'geographic space model' rather then the more generic 'geometric space model'.
2019-08-01	1.1	Hylke van der Schaaf	Chapter 14. SensorThings Sensing MQTT Extension	Add version prefix to MQTT topics.
2019-08-22	1.1	Hylke van der Schaaf	Many	Update version number in text and URIs from 1.0 to 1.1.
2019-08-22	1.1	Hylke van der Schaaf	Chapter 13. SensorThings Data Array Extension	Explain query parameters when used with dataArray extension; Changed examples to use absolute navigation links; Add @iot.nextLink and @iot.count to the examples; Fixed wording of test method; Fixed incorrect relative navigation link; Removed unexplained dataArray@iot.cou nt elements from examples.
2019-08-22	1.1	Hylke van der Schaaf	Chapter 2. Conformance	Grouped data model related requirements and conformance classes into a datamodel class

Date	Release	Author	Paragraph modified	Description
2019-09-09	1.1	Brian Miles	8.2.5. Sensor	Expand the Sensor encodingType with a ValueCode for webpages/URLs.
2019-10-22	1.1	Hylke van der Schaaf	Chapter 11. Batch Requests	Clarified batch- processing referencing mechanisms; Remove example request headers: If-Match, Content- Transfer-Encoding
2019-12-04	1.1	Hylke van der Schaaf	7.7. SensorThings API and Security	Added implications of conformance class list for security extensions

Annex C: Bibliography

[1]The GeoJSON Format Specification, January 15, 2015. Available Online: https://datatracker.ietf.org/doc/draft-butler-geojson/

[2]ITU-T Y.2060 Overview of the Internet of Things, 2012. Available Online:https://www.itu.int/rec/T-REC-Y.2060-201206-I

[3]OGC and ISO 19156:2001, OGC 10-004r3 and ISO 19156:2011(E), OGC Abstract Specification: Geographic information — Observations and Measurements. Available Online: http://portal.opengeospatial.org/files/?artifact_id=41579

[4]OGC 12-000, OGC® SensorML: Model and XML Encoding Standard. Available Online: http://www.opengeospatial.org/standards/sensorml

[5]RFC 5023, The Atom Publishing Protocol. Available Online: https://www.ietf.org/rfc/rfc5023.txt

[6]RFC 6902, JavaScript Object Notation (JSON) Patch. Available Online:https://www.ietf.org/rfc/rfc6902.txt

[1]www.opengeospatial.org/cite

[2] The two terms of IoT and WoT are frequently used interchangeably.

[3]In some cases, the Sensor in this data model can also be seen as the Procedure (method, algorithm, or instrument) defined in [OGC 10-004r3 and ISO 19156:2011].